# **EVERS=URCE**

# **Weekly Environmental Compliance Summary**

Project Name:

Sudbury to Hudson Transmission Reliability Project (USEPA Tracking # MAR1003UW)

**Project Location:** 

Sudbury, Hudson, and Stow, MA

Week of: June 26 to June 30, 2023

# **Summary of Activities Completed:**

- On-going Substation Work
- Cut & fill/Grading
  - o Parmenter to White Pond (Hudson)- final grading
- Installation of manholes and conduit
  - Conduit between MH #4 and MH #5 (Hudson roadway)
  - Conduit between MH #2 and MH #3 (Hudson roadway)
  - Conduit in segment 1 (Wilkins to Chestnut in Hudson and Stow)
  - MH #19 (Dutton Rd to Peakham Rd in Sudbury)
  - o Conduit in segment 11 (Horse Pond to Union in Sudbury)
- Chestnut St Bridge work (Hudson)
  - Excavating Chestnut St

## **Active Work Areas Being Inspected:**

- Sudbury Substation (Boston Post Road)
- Hudson Laydown Yards (555 Main Street and 17 Bonnazzoli Avenue and Stowe Court)
- All Construction Entrances (all along MBTA ROW now installed)
- Segments with erosion controls (all segments)
- All cut & fill activities (see above)
- All MH and conduit work (see above)


# Upcoming Work Activities for Next Three Weeks (6/26/2023 through 7/14/2023)

- Sudbury Substation Construction (G. Greene)
- Ongoing conduit work in Hudson ROW- MH #5-7 (Wilkins to Bridge 130) and MH #12- 13 (Parmenter to White Pond)
- MH and conduit work in roadway in Hudson (MH #1- MH #5)
- MH installation in Sudbury ROW- MH #19 (Segment 9- Dutton to Peakham), MH #18 (Segment 9- Dutton to Peakham), and MH #17 (Segment 8- Bridge 128 to Dutton Rd)
- Conduit work in Sudbury ROW- MH #22-MH #23 (Horse Pond to Union)
- Cut & fills in Sudbury- Segment 9 (Dutton to Peakham), Segment 10 (Peakham to Horse Pond), Segment 11 (Horse Pond to Union), and Segment 14 (Bridge 127 to Sudbury Substation)
- Final grading and installation of gravel in Segment 5 (Parmenter to White Pond) in Hudson
- Chestnut Street Bridge work to continue
- Bridge 127- Install sheeting
- Invasive species removal in Sudbury starting in segment 14 (SWCA)

# **Distribution List**

Lori Capone, Sudbury Conservation Agent
Kathy Sferra, Stow Conservation Agent
Pam Helinek, Hudson Conservation Agent
Adam Duchesneau, Sudbury Planning Director
Paul McKinlay, Weston and Sampson
Denise Bartone, Eversource
Matt Devlin, Eversource
Matt Lagoy, Eversource
Vinicius Ludovico, Eversource
David Couette, PARE Corp.
Denise Dembkoski, Stow Town Adminstrator
Rob Tomasso, PARE Corp.

Mike Hager, Eversource Jason Languedoc, BOND Matt Stock, BOND Matt Stordy, BOND Rebecca Weissman, SWCA Ariel Leclerc, SWCA Alison Holmes, SWCA Megan Aconfora, Eversource Darren Ducharme, ET&L Jeff Polidor, HWG Paul Orr, PARE Corp. Ethan Wilkins, ET&L David Klinch, Epsilon
Marty Dudek, CHG
Polina Safran, SWCA
Terry Ramborger, AECOM
Scott Egan, AECOM
Josh Surrette, Epsilon
Brianna Germain, Eversource
Miles Lang-Kennedy, Eversource
Mark Richardson, ET&L
Janet Carter Bernardi, HWG
Jake Matys, ET&L





Weekly ☐ Storm Event ☐ Daily ☒ Date: 6/27/2023 Time: 7:00am-2:30pm	Project Name:
Inspector name(s), title(s) and qualifications: Ariel Leclerc (SWCA), Compliance Monitor, CESSWI,	- Sudbury to Hudson
QCIS, QPSWPPP	Transmission Reliability Project
Others present/affiliation(s): Terry Ramborger (AECOM), Personnel from multiple companies also onsite	Project Location:
Precipitation/Weather (since last inspection): <b>Mixed, 40s-70s</b>	Sudbury, Hudson, Stow, and Marlborough, MA
Weather conditions (time of inspection & future outlook): Overcast, 60s-70s	USEPA #:
Inspection Location Description (include segment # and stationing): Segments 1-5, all laydown yards (Hudson), and MH#1-MH#5 areas	MAR1003UW
+Storm event info (approx): N/A Start date/time: N/A Duration:Amount of rainfall (inches): N/A	
Summary of Activities/Locations Inspected (include segment # and stationing): Conduit and ductbank installation in segment 1; Excavating Wilkins St to MH #5; Ductbank instal Excavating Chestnut St; Erosion repairs in segment 3; Grading in segment 5; Activities at laydowr	•
Inspection Notes:	
Any Significant Discharges of Sediment (or other) or Non-Compliance Actions?  No	
Identify presence of stockpiles and document when placed and when removed (week maximum for stock	kpiles)
Compliance with Previous Observations?  See comments below.  New Corrective Action Recommendations	
New Routine Maintenance Recommendations  □ □ □ □	
ENVIRONMENTAL COMPLIANCE	
Compliant with applicable permits and applicable environmental requirements? YES 🗵 NO 🗆 If no	ot, explain:
Other Comments & Observations	
- Repairs to E&S controls are needed in segment 1 (routine maintenance) Erosion observed at approximately Sta. #166 in segment 3 has been repaired and additional rip rap stone and silt fence have been installed to prevent further erosion. The sediment that deposited during this incident has been removed.	Anil C. Leller
acposited during tine including has been removed.	Authorized Signature
	6/27/2023
	Date





## **EVERSOURCE PROJECT MANAGER**

Name: Mike Hager

Phone: 508-341-5815 (mobile) Email: michael.hager@eversource.com

# EVERSOURCE ENVIRONMENTAL CONTACT

Name: Matt Devlin Phone: 508-596-0147

Email: matthew.devlin@eversource.com

# EVERSOURCE CONSTRUCTION SUPERVISOR

Name: Matt Lagoy Phone: 413-320-8752

Email Matthew.Lagoy@eversource.com

### ENVIRONMENTAL CONSULTANT

Primary Contact (Epsilon Associates)

Name: Marc Bergeron (Epsilon Associates)

Phone: 508-212-0420 (mobile)

Email: mbergeron@epsilonassociates.com

# Secondary Contact (SWCA)

Name: Rebecca Weissman (SWCA)

Phone: 339-203-7045

Email: rebecca.weissman@swca.com

## PRIME CONTRACTOR (BOND)

Primary Contact (BOND)
Name: Matt Stock

Phone: 617-512-6766

Email: mstock@bond-civilutility.com

# SUB CONTRACTOR (ET&L Corp.)

Name: Ethan Wilkins Phone: 978-501-9826

Email: ewilkins@etlcorp.com



# **Environmental Monitoring Photographs**

# Client Name: Eversource Site Location: Sudbury to Hudson Transmission Reliability Project Photo No.: 1 Date: 6/27/2023 Description: View of Bond working near MH #2 on Forest Ave. Facing southeast.

# Client Name: Eversource Site Location: Sudbury to Hudson Transmission Reliability Project Photo No.: 2 Date: 6/27/2023 Description: View of Bond working on Wilkins St. Facing southwest.



# **Environmental Monitoring Photographs**

# Client Name: Eversource Site Location: Sudbury to Hudson Transmission Reliability Project Photo No.: 3 Date: 6/27/2023 Description: View of Bond installing conduit in segment 1. Repairs to E&S controls are needed in this segment (routine maintenance). Facing west.

# Client Name: Eversource Site Location: Sudbury to Hudson Transmission Reliability Project Photo No.: 4 Date: 6/27/2023 Description: View of ET&L working at Chestnut St. Facing west.



# **Environmental Monitoring Photographs**

# **Epsilon**

# **PHOTOGRAPHIC LOG**

Client Name: Eversource

Site Location: Sudbury to Hudson Transmission Reliability Project

Town: Hudson

Photo No.: 5

Date: 6/27/2023

# **Description:**

Erosion observed at approximately Sta. #166 in segment 3 has been repaired and additional rip rap stone and silt fence have been installed to prevent further erosion. The sediment that deposited during this incident has been removed. Facing east.



# **Epsilon**

# **PHOTOGRAPHIC LOG**

Client Name: Eversource

Site Location: Sudbury to Hudson Transmission Reliability Project

Town: Hudson

Photo No.: 6

Date: 6/27/2023

# Description:

View of activities at laydown yard on Robert Bonazzoli Ave. Facing southwest.





Summary of Activities/Locations Inspected (include segment # and stationing): Activity noted within Sudbury substation. Bond conducting site work within segment 11 (conduit work).  Inspection Notes: Any Significant Discharges of Sediment (or other) or Non-Compliance Actions?	□ Weekly □ Storm Event ☒ Other Date: 6- Inspector name(s), title(s) and qualifications: Terry Ramborger (AECC Scientist, CPSS, CPESC, SPWS & EPA (CGP) Site Inspector Others present/affiliation(s): Eversource; G.Greene & Bond personne Precipitation/Weather (since last inspection): Mixed, 20 - 80s Weather conditions (time of inspection & future outlook): Sunny, 70s Inspection Location Description (include segment # and stationing): Se substation.  *Storm event info (approx): Start date/time: N/A Duration: N/A Amoun	gments 6-14, Sudbury	Project Name: Sudbury to Hudson Transmission Reliability Project  Project Location: Sudbury, Hudson, Stow, and Marlborough, MA  USEPA #: MAR1003UW
Inspection Notes: Any Significant Discharges of Sediment (or other) or Non-Compliance Actions?	Summary of Activities/Locations Inspected (include segment # an	d stationing):	
Any Significant Discharges of Sediment (or other) or Non-Compliance Actions?			•
Any Significant Discharges of Sediment (or other) or Non-Compliance Actions?			
Identify presence of stockpiles and document when placed and when removed (week maximum for stockpiles)			
Compliance with Previous Observations?	Any Significant Discharges of Sediment (or other) or Non-Compliance	Actions? ☐ Yes ⊠ No	
New Corrective Action Recommendations	Identify presence of stockpiles and document when placed and when r	emoved (week maximum for stockpiles)	☐ Yes   ⊠ No
New Routine Maintenance Recommendations?	Compliance with Previous Observations? ⊠ Yes □ No		
ENVIRONMENTAL COMPLIANCE  Compliant with applicable permits and applicable environmental requirements? YES NO If not, explain:  Other Comments & Observations  I conducted turtle sweeps within Segments 5-8, with actual work within segment 5 (grading).  Authorized Signature	New Corrective Action Recommendations ☐ Yes ☒ No		
Compliant with applicable permits and applicable environmental requirements? YES NO If not, explain:  Other Comments & Observations  I conducted turtle sweeps within Segments 5-8, with actual work within segment 5 (grading).  Authorized Signature	New Routine Maintenance Recommendations? ☐ Yes ☐ No		
Compliant with applicable permits and applicable environmental requirements? YES NO If not, explain:  Other Comments & Observations  I conducted turtle sweeps within Segments 5-8, with actual work within segment 5 (grading).  Authorized Signature			
Other Comments & Observations  I conducted turtle sweeps within Segments 5-8, with actual work within segment 5 (grading).  Authorized Signature			
I conducted turtle sweeps within Segments 5-8, with actual work within segment 5 (grading).  Authorized Signature	Compliant with applicable permits and applicable environmental require	ements? YES ⊠ NO ∐ If not, explai	n:
Authorized Signature	Other Comments & Observations		
·	I conducted turtle sweeps within Segments 5-8, with actual work v	vithin segment 5 (grading).	To Runborger
			Authorized Signature





## **EVERSOURCE PROJECT MANAGER**

Name: Mike Hager

Phone: 508-341-5815 (mobile)

Email: <u>Michael.hager@eversource.com</u>

### **EVERSOURCE ENVIRONMENTAL CONTACT**

Name: Matt Devlin Phone: 508-596-0147

Email: <u>matthew.devlin@eversource.com</u>

# EVERSOURCE CONSTRUCTION

SUPERVISOR

Name: Matt Lagoy Phone: 413-320-8752

Email: <u>matthew.Lagoy@eversource.com</u>

## **ENVIRONMENTAL CONSULTANT**

Primary Contact (Epsilon Associates)

Name: Marc Bergeron (Epsilon

Associates)

Phone: 508-212-0420 (mobile)

Email: mbergeron@epsilonassociates.com

Secondary Contact (SWCA)

Name: Rebecca Weissman (SWCA)

Phone: 339-203-7045

Email: Rebecca.weissman@swca.com

# PRIME CONTRACTOR (BOND)

Name: Matt Stock Phone: 617-512-6766

Email: <u>mstock@bond-civilutility.com</u>

## SUB CONTRACTOR (ET & L Corp.)

Name: Ethan Wilkins
Phone: 978-501-9826
Email: ewilkins@etlcorp.com

# $Environmental\,Monitoring\,Photographs$

# Client Name: Eversource Site Location: Sudbury to Hudson Transmission Reliability Project Photo No.: 1 Date: 6-27-23 Description: Work area within Segment 8, existing erosion control, looking westward.

# Client Name: Eversource Site Location: Sudbury to Hudson Transmission Reliability Project Photo No.: 2 Date: 6-27-23 Description: Work area within segment 9, manhole 19 area, existing erosion control, looking westward.

# **Epsilon**

# PHOTOGRAPHIC LOG

Client Name: Eversource

Site Location: Sudbury to Hudson Transmission Reliability Project

Town: Sudbury

Photo No.: 3

Date: 6-27-23

# Description:

Spoil pile within substation, existing erosion control (compost filter tubes), looking westward.



# **Epsilon**

# PHOTOGRAPHIC LOG

Client Name: Eversource

source Site Location: Sudbury to Hudson Transmission Reliability Project

Town: Sudbury

Photo No.: 4

Date: 6-27-23

# Description:

Work area within segment 10, manhole #20, existing erosion control, looking eastward.



# Environmental Monitoring Photographs

# **PHOTOGRAPHIC LOG**

Client Name: Eversource

Site Location: Sudbury to Hudson Transmission Reliability Project

Town: Sudbury

Photo No.: 5

Date: 6-27-23

# Description:

Work area within segment 11, conduit work, existing erosion control, looking eastward.



# Epsilon

# PHOTOGRAPHIC LOG

Client Name: Eversource

Photo No.: 6

Date: 6-27-23

Site Location: Sudbury to Hudson Transmission Reliability Project

Town: Sudbury

Description:

Work area within segment 12, existing erosion control, looking eastward.



# PHOTOGRAPHIC LOG

Client Name: Eversource

Site Location: Sudbury to Hudson Transmission Reliability Project

Town: Sudbury

Photo No.: 7

Date: 6-27-23

Description:

Work area within Segment 13, manhole #25, existing erosion control, looking eastward.



# PHOTOGRAPHIC LOG

Client Name: Eversource

Date: 6-27-23

Site Location: Sudbury to Hudson Transmission Reliability Project

Town: Sudbury

Photo No.: 8 Description:

Work area within Segment 14, existing erosion control, looking

eastward.







Weekly ☐ Storm Event ☐ Daily ☒ Date: 6/28/2023 Time: 7:00am-2:00pm	Project Name:
Inspector name(s), title(s) and qualifications: Ariel Leclerc (SWCA), Compliance Monitor, CESSWI,	Sudbury to Hudson Transmission Reliability
QCIS, QPSWPPP Others present/affiliation(s): Terry Ramborger (AECOM), Personnel from multiple companies also	Project
onsite	Project Location:
Precipitation/Weather (since last inspection): Mixed, 40s-70s	Sudbury, Hudson, Stow, and Marlborough, MA
Weather conditions (time of inspection & future outlook): Cloudy, 60s-70s	USEPA #:
Inspection Location Description (include segment # and stationing): Segments 1-5, all laydown yards (Hudson), and MH#1-MH#5 areas	MAR1003UW
+Storm event info (approx): N/A Start date/time: N/A Duration:Amount of rainfall (inches): N/A	
Summary of Activities/Locations Inspected (include segment # and stationing): Conduit and ductbank installation in segment 1; Excavating Wilkins St to MH #5; Ductbank installat Excavating Chestnut St; Grading in segment 5; Activities at laydown yards.	tion east of MH #2 on Forest Ave;
Inspection Notes:	
Any Significant Discharges of Sediment (or other) or Non-Compliance Actions?  No	
Identify presence of stockpiles and document when placed and when removed (week maximum for stockp	iles)
Compliance with Previous Observations?  See comments below.  New Corrective Action Recommendations	
New Routine Maintenance Recommendations  □ □ □ □	
ENVIRONMENTAL COMPLIANCE  Compliant with applicable parasite and applicable environmental requirements? VES NO D If not	avalain.
Compliant with applicable permits and applicable environmental requirements? YES ⊠ NO □ If not,	explain:
Other Comments & Observations	
- Repairs to E&S controls are needed in segment 1 (routine maintenance).	Anal C. Le auer
	Authorized Signature
	6/28/2023
	Date





## **EVERSOURCE PROJECT MANAGER**

Name: Mike Hager

Phone: 508-341-5815 (mobile) Email: michael.hager@eversource.com

# EVERSOURCE ENVIRONMENTAL CONTACT

Name: Matt Devlin Phone: 508-596-0147

Email: matthew.devlin@eversource.com

# EVERSOURCE CONSTRUCTION SUPERVISOR

Name: Matt Lagoy Phone: 413-320-8752

Email Matthew.Lagoy@eversource.com

### ENVIRONMENTAL CONSULTANT

Primary Contact (Epsilon Associates)

Name: Marc Bergeron (Epsilon Associates)

Phone: 508-212-0420 (mobile)

Email: mbergeron@epsilonassociates.com

# Secondary Contact (SWCA)

Name: Rebecca Weissman (SWCA)

Phone: 339-203-7045

Email: rebecca.weissman@swca.com

## PRIME CONTRACTOR (BOND)

Primary Contact (BOND)
Name: Matt Stock

Phone: 617-512-6766

Email: mstock@bond-civilutility.com

# SUB CONTRACTOR (ET&L Corp.)

Name: Ethan Wilkins Phone: 978-501-9826

Email: ewilkins@etlcorp.com



# **Environmental Monitoring Photographs**

# Client Name: Eversource Site Location: Sudbury to Hudson Transmission Reliability Project Town: Hudson Town: Hudson Photo No.: 1 Date: 6/28/2023 Description: View of Bond working near MH #2 on Forest Ave. Facing southeast.





# **Environmental Monitoring Photographs**


# Client Name: Eversource Site Location: Sudbury to Hudson Transmission Reliability Project Photo No.: 3 Date: 6/28/2023 Description: View of Bond installing conduit in segment 1. Repairs to E&S controls are needed in this segment (routine maintenance). Facing west.

# Client Name: Eversource Site Location: Sudbury to Hudson Transmission Reliability Project Photo No.: 4 Date: 6/28/2023 Description: View of ET&L working at Chestnut St. Facing west.



# **Environmental Monitoring Photographs**

# Client Name: Eversource Site Location: Sudbury to Hudson Transmission Reliability Project Photo No.: 5 Date: 6/28/2023 Description: View of segment 2 from Bridge 130. Facing west.





☐ Weekly ☐ Storm Event ☒ Other Date: 6-28-23 Time: 6AM-2PM	Project Name:
Inspector name(s), title(s) and qualifications: Terry Ramborger (AECOM), Senior Environmental	Sudbury to Hudson Transmission Reliability
Scientist, CPSS, CPESC, SPWS & EPA (CGP) Site Inspector	Project
Others present/affiliation(s): Eversource; G.Greene & Bond personnel.	Project Location:
Precipitation/Weather (since last inspection): Mixed, 20 - 80s	Sudbury, Hudson, Stow, and
Weather conditions (time of inspection & future outlook): Cloudy, 70s	Marlborough, MA
Inspection Location Description (include segment # and stationing): Segments 6-14, Sudbury substation.	USEPA #:
<sup>+</sup> Storm event info (approx): Start date/time: N/A Duration: N/A Amount of rainfall (inches):N/A	MAR1003UW
Summary of Activities/Locations Inspected (include segment # and stationing):	
Activity noted within Sudbury substation. Bond conducting site work within segment 11 (conduit	work). Bond conducting manhole work
within segment 9. ET&L working (placement of orange fencing) within segment 11.	
Inspection Notes:	
Any Significant Discharges of Sediment (or other) or Non-Compliance Actions? ☐ Yes ☒ No	
Identify presence of stockpiles and document when placed and when removed (week maximum for stockpiles)	les) □ Yes  ⊠ No
Compliance with Previous Observations? ⊠ Yes □ No	
New Corrective Action Recommendations ☐ Yes ☒ No	
New Routine Maintenance Recommendations? ☐ Yes ☒ No	
ENVIRONMENTAL COMPLIANCE	
Compliant with applicable permits and applicable environmental requirements? YES ⊠ NO ☐ If not, €	xplain:
Other Comments & Observations	
I conducted turtle sweeps within Segments 5-8, with actual work within segment 5 (grading).	Tay Runborger
	Authorized Signature
	Date 6-28-23





## **EVERSOURCE PROJECT MANAGER**

Name: Mike Hager

Phone: 508-341-5815 (mobile)

Email: <u>Michael.hager@eversource.com</u>

### **EVERSOURCE ENVIRONMENTAL CONTACT**

Name: Matt Devlin Phone: 508-596-0147

Email: <u>matthew.devlin@eversource.com</u>

# EVERSOURCE CONSTRUCTION

SUPERVISOR

Name: Matt Lagoy Phone: 413-320-8752

Email: <u>matthew.Lagoy@eversource.com</u>

## **ENVIRONMENTAL CONSULTANT**

Primary Contact (Epsilon Associates)

Name: Marc Bergeron (Epsilon

Associates)

Phone: 508-212-0420 (mobile)

Email: mbergeron@epsilonassociates.com

Secondary Contact (SWCA)

Name: Rebecca Weissman (SWCA)

Phone: 339-203-7045

Email: Rebecca.weissman@swca.com

# PRIME CONTRACTOR (BOND)

Name: Matt Stock Phone: 617-512-6766

Email: <u>mstock@bond-civilutility.com</u>

## SUB CONTRACTOR (ET & L Corp.)

Name: Ethan Wilkins
Phone: 978-501-9826
Email: ewilkins@etlcorp.com

# $Environmental\,Monitoring\,Photographs$

# Epsilon Client Name: Eversource

# PHOTOGRAPHIC LOG

Site Location: Sudbury to Hudson Transmission Reliability Project

Town: Sudbury

Photo No.: 1

Date: 6-28-23

# Description:

Work area within Segment 7, existing erosion control, looking westward.



# **Epsilon**

# PHOTOGRAPHIC LOG

Client Name: Eversource

Site Location: Sudbury to Hudson Transmission Reliability Project

Town: Sudbury

Photo No.: 2

Date: 6-28-23

# Description:

Work area within segment 8, existing erosion control, looking westward.



# PHOTOGRAPHIC LOG

Client Name: Eversource

Site Location: Sudbury to Hudson Transmission Reliability Project

Town: Sudbury

Photo No.: 3

Date: 6-28-23

Description:

Work area within segment 9, existing erosion control, looking eastward.



# PHOTOGRAPHIC LOG

Client Name: Eversource

Site Location: Sudbury to Hudson Transmission Reliability Project

Town: Sudbury

Photo No.: 4

Date: 6-28-23

Description:

Work area within segment 9, manhole #19, existing erosion control, looking westward.



# Environmental Monitoring Photographs

# **PHOTOGRAPHIC LOG**

Client Name: Eversource

Site Location: Sudbury to Hudson Transmission Reliability Project

Town: Sudbury

Photo No.: 5

Date: 6-28-23

# Description:

Work area within segment 11, conduit work, existing erosion control, looking eastward.



# Epsilon

# PHOTOGRAPHIC LOG

Client Name: Eversource

Date: 6-28-23

Site Location: Sudbury to Hudson Transmission Reliability Project

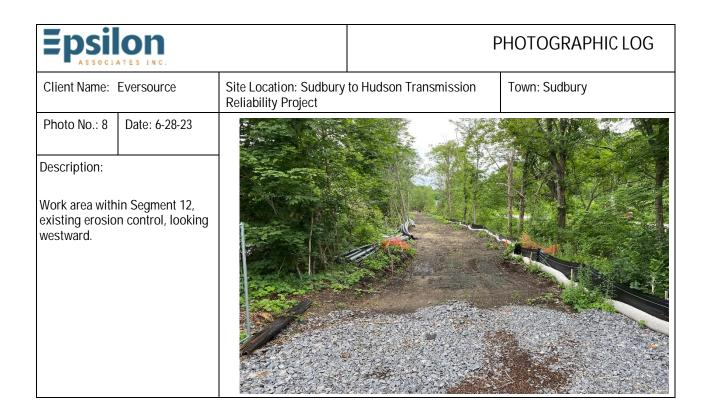
Town: Sudbury

Photo No.: 6 Description:

Work area within segment 11, ET&L installing orange fencing, existing erosion control, looking westward.



# Client Name: Eversource Site Location: Sudbury to Hudson Transmission Reliability Project Photo No.: 7 Date: 6-28-23 Description: Work area within Segment 13, manhole #25, existing erosion control, looking eastward.





☐ Weekly ☐ Storm Event ☒ Other Date: 6-30-23 Time: 6AM — 2PM	Project Name:
Inspector name(s), title(s), and qualifications: Terry Ramborger (AECOM), Senior Environmental Scientist, CPSS, CPESC, SPWS & EPA (CGP) Site Inspector	Sudbury to Hudson Transmission Reliability
Others present/affiliation(s): G.Greene, Bond & ET&L personnel	Project
Precipitation/Weather (since last inspection): Mixed, 40 - 90s	Project Location:
Weather conditions (time of inspection & future outlook): Sunny 70-80s	Sudbury, Hudson, Stow, and Marlborough, MA
Inspection Location Description (include segment # and stationing): Project wide - Hudson to Sudbury	USEPA #:
*Storm event info (approx): Start date/time: N/A Duration: N/A Amount of rainfall N/A (inches):	MAR1003UW
Summary of Activities/Locations Inspected (include segment # and stationing):	oue Court 9 47 Denomal: Avenue (ell
Continued activity within the substation, activity noted within laydown yards located at 555 Main, 25 Sto in Hudson). Bond conducting conduit work & erosion control repairs within segments 1 & 11. Bond	
manhole #2 & Wilkins Street. ET&L conducting grading work within segment 5. Bond preparing for ma	
Inspection Notes:	
Any Significant Discharges of Sediment (or other) or Non-Compliance Actions? ☐ Yes ☐ No	
Identify presence of stockpiles and document when placed and when removed (week maximum for stockpiles)	☐ Yes
Compliance with Previous Observations? ⊠ Yes □ No	
New Corrective Action Recommendations? ☐ Yes ☐ No	
New Routine Maintenance Recommendations? ☐ Yes ☐ No	
ENVIRONMENTAL COMPLIANCE	
Compliant with applicable permits and applicable environmental requirements? YES ☒ NO ☐ If not, expla	in:
Other Comments & Observations	
I conducted turtle sweeps within segments 5, 6, 7 & 8, with actual work within segments 5 (grading).	Tay Runborger
	Authorized Signature
	Date 6-30-23





## **EVERSOURCE PROJECT MANAGER**

Name: Mike Hager

Phone: 508-341-5815 (mobile)

Email: <u>Michael.hager@eversource.com</u>

## **EVERSOURCE ENVIRONMENTAL CONTACT**

Name: Matt Devlin Phone: 508-596-0147

Email: matthew.devlin@eversource.com

# EVERSOURCE CONSTRUCTION

**SUPERVISOR** 

Name: Matt Lagoy Phone: 413-320-8752

Email: <u>matthew.Lagoy@eversource.com</u>

### **ENVIRONMENTAL CONSULTANT**

Primary Contact (Epsilon Associates)

Name: Marc Bergeron (Epsilon

Associates)

Phone: 508-212-0420 (mobile)

Email: <u>mbergeron@epsilonassociates.com</u>

Secondary Contact (SWCA)

Name: Rebecca Weissman (SWCA)

Phone: 339-203-7045

Email: Rebecca.weissman@swca.com

# PRIME CONTRACTOR (BOND)

Name: Matt Stock Phone: 617-512-6766

Email: <u>mstock@bond-civilutility.com</u>

# SUB CONTRACTOR (ET & L Corp.)

Name: Ethan Wilkins Phone: 978-501-9826 Email: ewilkins@etlcorp.com



# Environmental Monitoring Photographs

Client Name: Eversource Site Location: Sudbury to Hudson Transmission Reliability Project

Photo No.: 1 Date: 6-30-23

Description:
Chestnut Street crossing, toward segment 1, looking westward.

# Epsilon

**PHOTOGRAPHIC LOG** 

Site Location: Sudbury to Hudson Transmission Reliability Project

Town: Hudson

Photo No.: 2 Date: 6-30-23

Description:

Work area within segment 4, existing erosion control, looking westward.





# Environmental Monitoring Photographs

Client Name: Eversource

Site Location: Sudbury to Hudson Transmission Reliability Project

Photo No.: 3 Date: 6-30-23

Description:

Work area within segment 5, existing erosion control, looking westward.

# Client Name: Eversource Site Location: Sudbury to Hudson Transmission Reliability Project Photo No.: 4 Date: 6-30-23 Description: Work area within segment 6, existing erosion control, looking eastward.





# Environmental Monitoring Photographs

Client Name: Eversource Site Location: Sudbury to Hudson Transmission Reliability Project

Photo No.: 5 Date: 6-30-23

Description:
Work area within segment 8, existing erosion control, looking westward.

# Epsilon ASSOCIATES INC.

PHOTOGRAPHIC LOG

Client Name: Eversource

Site Location: Sudbury to Hudson Transmission Reliability Project

Town: Sudbury

Photo No.: 6 Date: 6-30-23

Description:

Bond conducting conduit work within Segment 11, existing erosion control, looking westward.







# Environmental Monitoring Photographs

Client Name: Eversource Site Location: Sudbury to Hudson Transmission Reliability Project

Photo No.: 7 Date: 6-30-23

Description:

Segment 11 manhole #23, existing erosion control, looking westward.

# **Epsilon**

# **PHOTOGRAPHIC LOG**

Client Name: Eversource

Site Location: Sudbury to Hudson Transmission Reliability Project


Town: Sudbury

Photo No.: 8 Date: 6-30-23

Description:

Spoil pile at Sudbury Substation, existing tubes (erosion control) installed & functioning correctly, looking southward.







☑ Weekly ☐ Storm Event ☐ Other Date: 6-26-2023 Time: 7:00am-2:00pm	Project Name:
Inspector name(s), title(s) and qualifications: Ariel Leclerc (SWCA), Compliance Monitor, CESSWI,	Sudbury to Hudson Transmission Reliability
QCIS, QPSWPPP Others present/affiliation(s): Terry Ramborger (AECOM), Personnel from multiple companies also	Project
onsite	Project Location:  Sudbury, Hudson, Stow, and
Precipitation/Weather (since last inspection): Mixed, 40-80s  Weather conditions (time of inspection & future outlook): Cloudy, 60s-70s	Marlborough, MA
Inspection Location Description (include segment # and stationing): Segments 1-5, all laydown yards	USEPA #:
(Hudson), and MH#1-MH#5 areas	MAR1003UW
*Storm event info (approx): Start date/time: N/A Duration: N/A Amount of rainfall (inches): N/A	
Summary of Activities/Locations Inspected (include segment # and stationing):  Conduit and ductbank installation in segment 1; Excavating Wilkins St to MH #5; Ductbank install	ation past of MH #2 on Forest Ave:
Excavating Chestnut St; Grading in segment 5; Activities at laydown yards; Segments 2, 3, and 4 also	
	-
Inspection Notes:	
Any Significant Discharges of Sediment (or other) or Non-Compliance Actions? ☐ Yes ⊠ No	
Identify presence of stockpiles and document when placed and when removed (week maximum for stockpiles)	☐ Yes   ⊠ No
Compliance with Previous Observations? ☐ Yes	
See comments section below.	
New Corrective Action Recommendations? ☐ Yes   ☑ No	
New Routine Maintenance Recommendations? ☐ Yes   ⊠ No	
Trew results maintenance resemble reaction.	
ENVIRONMENTAL COMPLIANCE	
Compliant with applicable permits and applicable environmental requirements? 🛛 Yes 🗀 No If not, expla	in:
Other Comments & Observations	
-This SWPPP inspection covers Segments 1-5, all laydown yards (Hudson), and MH#1-MH#4 areas. Balance of SWPPP inspection- Segments 6-14 and Sudbury Substation carried out by Terry Ramborger (AECOM).	Avil (Lecuer
	Jume C. all orac
-Repairs to E&S controls are needed in segment 1 (routine maintenance).	
-As noted on reports in the past, stormwater from adjacent property flows onto project ROW in	Authorized Signature
- '	
-As noted on reports in the past, stormwater from adjacent property flows onto project ROW in segment 3 during heavy rains. During this week's rains, stormwater flow from adjacent property eroded exposed soils at multiple locations in this segment. Sediment appears to have deposited outside of LOW, but did not impact any jurisdictional areas. Recommend repairing erosion, removing	Authorized Signature  Date
-As noted on reports in the past, stormwater from adjacent property flows onto project ROW in segment 3 during heavy rains. During this week's rains, stormwater flow from adjacent property eroded exposed soils at multiple locations in this segment. Sediment appears to have deposited outside of LOW, but did not impact any jurisdictional areas. Recommend repairing erosion, removing	Authorized Signature  Date
-As noted on reports in the past, stormwater from adjacent property flows onto project ROW in segment 3 during heavy rains. During this week's rains, stormwater flow from adjacent property eroded exposed soils at multiple locations in this segment. Sediment appears to have deposited outside of LOW, but did not impact any jurisdictional areas. Recommend repairing erosion, removing	Authorized Signature  Date
-As noted on reports in the past, stormwater from adjacent property flows onto project ROW in segment 3 during heavy rains. During this week's rains, stormwater flow from adjacent property eroded exposed soils at multiple locations in this segment. Sediment appears to have deposited outside of LOW, but did not impact any jurisdictional areas. Recommend repairing erosion, removing	Authorized Signature  Date
-As noted on reports in the past, stormwater from adjacent property flows onto project ROW in segment 3 during heavy rains. During this week's rains, stormwater flow from adjacent property eroded exposed soils at multiple locations in this segment. Sediment appears to have deposited outside of LOW, but did not impact any jurisdictional areas. Recommend repairing erosion, removing	Authorized Signature  Date
-As noted on reports in the past, stormwater from adjacent property flows onto project ROW in segment 3 during heavy rains. During this week's rains, stormwater flow from adjacent property eroded exposed soils at multiple locations in this segment. Sediment appears to have deposited outside of LOW, but did not impact any jurisdictional areas. Recommend repairing erosion, removing	Authorized Signature  Date
-As noted on reports in the past, stormwater from adjacent property flows onto project ROW in segment 3 during heavy rains. During this week's rains, stormwater flow from adjacent property eroded exposed soils at multiple locations in this segment. Sediment appears to have deposited outside of LOW, but did not impact any jurisdictional areas. Recommend repairing erosion, removing	Authorized Signature  Date
-As noted on reports in the past, stormwater from adjacent property flows onto project ROW in segment 3 during heavy rains. During this week's rains, stormwater flow from adjacent property eroded exposed soils at multiple locations in this segment. Sediment appears to have deposited outside of LOW, but did not impact any jurisdictional areas. Recommend repairing erosion, removing	Authorized Signature  Date





## **EVERSOURCE PROJECT MANAGER**

Name: Mike Hager

Phone: 508-341-5815 (mobile)

Email: <u>Michael.hager@eversource.com</u>

### **EVERSOURCE ENVIRONMENTAL CONTACT**

Name: Matt Devlin Phone: 508-596-0147

Email: matthew.devlin@eversource.com

# EVERSOURCE CONSTRUCTION

**SUPERVISOR** 

Name: Matt Lagoy Phone: 413-320-8752

Email: <u>matthew.Lagoy@eversource.com</u>

## **ENVIRONMENTAL CONSULTANT**

Primary Contact (Epsilon Associates)

Name: Marc Bergeron (Epsilon

Associates)
Phone: 508-212-0420 (mobile)

Email: mbergeron@epsilonassociates.com

Secondary Contact (SWCA)

Name: Rebecca Weissman (SWCA)

Phone: 339-203-7045

Email: Rebecca.weissman@swca.com

# PRIME CONTRACTOR (BOND)

Name: Matt Stock Phone: 617-512-6766

Email: <u>mstock@bond-civilutility.com</u>

## SUB CONTRACTOR (ET & L Corp.)

Name: Ethan Wilkins
Phone: 978-501-9826
Email: ewilkins@etlcorp.com

Section A – General Information  (If necessary, complete additional inspection reports for each separate inspection location.)		
Inspector Information		
Inspector Name: Ariel Leclerc, CESSWI, QCIS, QPSWPPP	Title: Compliance Monitor	
Company Name: SWCA Environmental Consultants	Email: ariel.leclerc@swca.com	
Address: 153 Cordaville Road, Suite 130, Southborough, MA 01772	Phone Number: 401-496-8471	
Inspection	on Details	
Inspection Date: 6/26/2023	Inspection Location: Segments 1-5, all laydown yards (Hudson), and MH#1-MH#5 areas. Balance of SWPPP inspection- Segments 6-14 and Sudbury Substation carried out by Terry Ramborger (AECOM).	
Inspection Start Time: 7:00am	Inspection End Time: 2:00pm	
Current Phase of Construction: Work at ROW, roads, and laydown yards	Weather Conditions During Inspection: Cloudy, 60s-70s	
Did you determine that any portion of your site was unsafe for inspection per CGP	Part 4.5? ☐ Yes ☑ No	
If "Yes," provide the following information:		
Location of unsafe conditions:		
The conditions that prevented you inspecting this location:		
Indicate the required inspection frequency: (Check all that apply. You may be su	bject to different inspection frequencies in different areas of the site.)	
Standard Frequency (CGP Part 4.2):  At least once every 7 calendar days; OR  Once every 14 calendar days and within 24 hours of the occurrence of either:		
<ul> <li>A storm event that produces 0.25 inches or more of rain within a 24-hour period, or</li> <li>A snowmelt discharge from a storm event that produces 3.25 inches or more of snow within a 24-hour period</li> </ul>		
Increased Frequency (CGP Part 4.3.1) (If site discharges to sediment or nutrient-impaired waters or to waters designated as Tier 2, Tier 2.5, or Tier 3):  Solution    Once every 7 calendar days and within 24 hours of the occurrence of either:		
<ul> <li>A storm event that produces 0.25 inches or more of rain within a 24-hou</li> <li>A snowmelt discharge from a storm event that produces 3.25 inches or</li> </ul>		

Reduced Frequency (CGP Part 4.4):
□ For stabilized areas: Twice during first month, no more than 14 calendar days apart; then once per month after first month until permit coverage is terminated □ For stabilized areas on "linear construction sites": Twice during first month, no more than 14 calendar days apart; then once more within 24 hours of the
occurrence of either:
<ul> <li>A storm event that produces 0.25 inches or more of rain within a 24-hour period, or</li> <li>A snowmelt discharge from a storm event that produces 3.25 inches or more of snow within a 24-hour period</li> </ul>
For arid, semi-arid, or drought-stricken areas during seasonally dry periods or during drought: Once per month and within 24 hours of the occurrence of either:
<ul> <li>A storm event that produces 0.25 inches or more of rain within a 24-hour period, or</li> <li>A snowmelt discharge from a storm event that produces 3.25 inches or more of snow within a 24-hour period</li> </ul>
☐ For frozen conditions where construction activities are being conducted: Once per month
Was this inspection triggered by a storm event producing 0.25 inches or more of rain within a 24-hour period? ☐ Yes ☒ No
If "Yes," how did you determine whether the storm produced 0.25 inches or more of rain?  On-site rain gauge:  Weather station representative of site.
Weather station location:
Total rainfall amount that triggered the inspection (inches): N/A
Was this inspection triggered by a snowmelt discharge <u>from</u> a <u>storm event producing</u> 3.25 inches <u>or more of snow within a 24-hour period</u> ? ☐ Yes ☒ No
If "Yes," how did you determine whether the storm produced 3.25 inches or more of snow?  On-site rain gauge Weather station representative of site. Weather station location:
Total snowfall amount that triggered the inspection (inches): N/A

	Section B – Condition and Effectiveness of Erosion and Sediment (E&S) Controls (CGP Part 2.2)  (Insert additional rows if needed)						
Type and Location of E&S Control	Conditions Requiring Routine Maintenance? <sup>1</sup>	If "Yes," How Many Times (Including This Occurrence) Has This Condition Been Identified?	Conditions Requiring Corrective Action? <sup>2, 3</sup>	Date on Which Condition First Observed (If Applicable)?	Description of Conditions Observed		
Silt Fencing at Entrance     pads throughout	☐ Yes ⊠ No	N/A	☐ Yes ☒ No	N/A	Silt fence is installed per the plan at construction entrances throughout.		
2. Construction Entrance Pads	☐ Yes ☒ No	N/A	☐ Yes ☒ No	N/A	Construction entrance pads are operating properly.		
3. Filter Tubes at MH#1 area at Hudson Power & Light	□ Yes □ No	N/A	☐ Yes ☒ No	N/A	Filter tubes are operating properly.		
4. Silt Fencing at laydown yards (25 Stowe Ct and 17 Bonazzoli Avenue)	☐ Yes ☒ No	N/A	☐ Yes ☒ No	N/A	Silt fence is operating properly.		
5. Straw Wattles in Hudson	☐ Yes ⊠ No	N/A	□ Yes ⊠ No	N/A	Straw wattles are operating properly. It is recommended that straw wattles with plastic netting be replaced with biodegradable compost filter tubes (per Eversource requirement).		
6. Silt Fencing on ROW in Hudson	⊠ Yes □ No	1	☐ Yes ☒ No	6/19/2023	-Repair silt fence and filter tubes where needed in segment 1 (routine maintenance).		
7. Silt Fencing & Filter Tubes in Stow (segment 1 Off Chestnut St)	⊠ Yes □ No	1	☐ Yes ☒ No	6/19/2023	-Repair silt fence and filter tubes where needed in segment 1 (routine maintenance).		
8. Filter Tubes in Hudson	⊠ Yes □ No	1	☐ Yes ☒ No	6/19/2023	-Repair silt fence and filter tubes where needed in segment 1 (routine maintenance).		
9. Inlet protection	□ Yes ⊠ No	N/A	□ Yes ⊠ No	N/A	-Silt sack inlet protection installed in catch basin at Wilkins Street entrance pad & operating properlySilt sack inlet protection installed in catch basins at Main Street entrance pad & operating properlySilt sack inlet protection is installed in catch basins near active work on Forest Ave & operating properly.		
10. Turbidity curtain/floating silt fencing in Hudson	☐ Yes ☒ No	N/A	☐ Yes ☒ No	N/A	Floating silt fencing installed & operating properly within segments 2/3 at Bridge 130.		

11. Silt fence & Filter Tubes along Forest Ave at MH #4	□ Yes ⊠ No	N/A	☐ Yes ⊠ No	N/A	Silt fence & filter tubes are operating properly.
	nts and record the req	•			e location (including this occurrence), follow the e why you believe the specific condition should

<sup>2</sup>Corrective actions are triggered only for specific conditions (CGP Part 5.1):

- 1. A stormwater control needs a significant repair or a new or replacement control is needed, or, in accordance with Part 2.1.4.c, you find it necessary to repeatedly (i.e., three (3) or more times) conduct the same routine maintenance fix to the same control at the same location (unless you document in your inspection report under Part 4.7.1.c that the specific reoccurrence of this same problem should still be addressed as a routine maintenance fix under 2.1.4); or
- 2. A stormwater control necessary to comply with the requirements of this permit was never installed, or was installed incorrectly; or
- 3. Your discharges are not meeting applicable water quality standards; or
- 4. A prohibited discharge has occurred (see CGP Part 1.3); or
- 5. During the discharge from site dewatering activities:
  - a. The weekly average of your turbidity monitoring results exceeds the 50 NTU benchmark (or alternate benchmark if approved by EPA pursuant to Part 3.3.2.b); or
  - b. You observe or you are informed by EPA, State, or local authorities of the presence of the conditions specified in Part 4.6.3.e.

<sup>&</sup>lt;sup>1</sup> Routine maintenance includes minor repairs or other upkeep performed to ensure that the site's stormwater controls remain in effective operating condition, not including significant repairs or the need to install a new or replacement control. Routine maintenance is also required for specific conditions: (1) for perimeter controls, whenever sediment has accumulated to half or more the above-ground height of the control (CGP Part 2.2.3.c.i); (2) where sediment has been tracked-out from the site onto paved roads, sidewalks, or other paved areas (CGP Part 2.2.4.d); (3) for inlet protection measures, when sediment accumulates, the filter becomes clogged, and/or performance is compromised (CGP Part 2.2.10.b); and (4) for sediment basins, as necessary to maintain at least half of the design capacity of the basin (CGP Part 2.2.12.f)

<sup>&</sup>lt;sup>3</sup> If a condition on your site requires a corrective action, you must also fill out a corrective action log found at https://www.epa.gov/npdes/construction-general-permit-resources-tools-and-templates. See CGP Part 5.4 for more information.

Sec	Section C – Condition and Effectiveness of Pollution Prevention (P2) Practices and Controls (CGP Part 2.3)  (Insert additional rows if needed)						
Type and Location of P2 Practices and Controls	Conditions Requiring Routine Maintenance? <sup>1</sup>	If "Yes," How Many Times (Including This Occurrence) Has This Condition Been Identified?	Conditions Requiring Corrective Action? <sup>2, 3</sup>	Date on Which Condition First Observed (If Applicable)?	Description of Conditions Observed		
Sanitary waste facilities, project wide	☐ Yes ⊠ No	N/A	☐ Yes ⊠ No	N/A	No issues observed.		
2. Storage handling of materials	☐ Yes ☒ No	N/A	☐ Yes ⊠ No	N/A	No issues observed.		
3. Sediment tracking/street sweeping	☐ Yes ☒ No	N/A	☐ Yes ☒ No	N/A	No issues observed.		
4. Fuel tank (600 gallons) at 555 Main Street laydown yard	☐ Yes ☒ No	N/A	☐ Yes ☒ No	N/A	No issues observed.		

If the same routine maintenance was found to be necessary three or more times for the same control at the same location (including this occurrence), follow the corrective action requirements and record the required information in your corrective action log, or describe here why you believe the specific condition should still be addressed as routine maintenance:

	Sec	tion D – Stabilization (Insert addit	of Exposed Soil (CG ional rows if needed)	P Part 2.2.14)	
Specific Location That Has Been or Will Be Stabilized	Stabilization Method and Applicable Deadline	Stabilization Initiated?	Final Stabilization Criteria Met?	Final Stabilization Photos Taken?	Notes
1.		☐ Yes ☐ No  If "Yes," date initiated:	☐ Yes ☐ No If "Yes," date criteria met:	☐ Yes ☐ No	
2.		☐ Yes ☐ No  If "Yes," date initiated:	☐ Yes ☐ No If "Yes," date criteria met:	☐ Yes ☐ No	
3.		☐ Yes ☐ No  If "Yes," date initiated:	☐ Yes ☐ No  If "Yes," date criteria met:	☐ Yes ☐ No	
4.		☐ Yes ☐ No  If "Yes," date initiated:	☐ Yes ☐ No  If "Yes," date criteria met:	☐ Yes ☐ No	
5.		☐ Yes ☐ No  If "Yes," date initiated:	☐ Yes ☐ No If "Yes," date criteria met:	☐ Yes ☐ No	

(Insert additional rows if needed)

Was a discharge (not including dewatering) occurring from any part of your site at the time of the inspection?<sup>4</sup> □ Yes ⋈ No

# If "Yes," for each point of discharge, document the following:

- The visual quality of the discharge.
- The characteristics of the discharge, including color; odor; floating, settled, or suspended solids; foam; oil sheen; and other indicators of stormwater pollutants.
- Signs of the above pollutant characteristics that are visible from your site and attributable to your discharge in receiving waters or in other constructed or natural site drainage features.

Discharge Location	Observations
1. Segment 3	Documentation of discharge from 6/24/2023- 6/26/2023: As noted on reports in the past, stormwater from adjacent property flows onto project ROW in segment 3 during heavy rains. During this week's rains, stormwater flow from adjacent property eroded exposed soils at multiple locations in this segment. Stormwater discharge was not in progress during inspection. Sediment appears to have deposited outside of LOW, but did not impact any jurisdictional areas. Recommend repairing erosion, removing deposited sediment, and considering the installation of additional BMPs in this area.
2.	
3.	
4.	
5.	

<sup>&</sup>lt;sup>4</sup> If a dewatering discharge was occurring, you must conduct a dewatering inspection pursuant to CGP Part 4.3.2 and complete a separate dewatering inspection report.

# Section F – Signature and Certification (CGP Part 4.7.2)

"I certify under penalty of law that this document and all attachments were prepared under my direction or supervision in accordance with a system designed to assure that qualified personnel properly gathered and evaluated the information contained therein. Based on my inquiry of the person or persons who manage the system, or those persons directly responsible for gathering the information, the information contained is, to the best of my knowledge and belief, true, accurate, and complete. I have no personal knowledge that the information submitted is other than true, accurate, and complete. I am aware that there are significant penalties for submitting false information, including the possibility of fine and imprisonment for knowing violations."


MANDATORY: Signature of Operator or "Duly Authorized Representative:"					
Signature: And C. Liller	Date: 6-26-2023				
Printed Name: Ariel Leclerc, CESSWI, QCIS, QPSWPPP	Affiliation: Compliance Monitor – SWCA, Inc.				
OPTIONAL: Signature of Contractor or Subcontractor					
Signature:	Date:				
Printed Name:	Affiliation:				


# **Environmental Monitoring Photographs**

# Client Name: Eversource Site Location: Sudbury to Hudson Transmission Reliability Project Photo No.: 1 Date: 6-26-2023 Description: View of Bond working near MH #2 on Forest Ave. Facing southeast.

# Client Name: Eversource Site Location: Sudbury to Hudson Transmission Reliability Project Photo No.: 2 Date: 6-26-2023 Description: View of Bond working on Wilkins St. Facing southwest.

# Client Name: Eversource Site Location: Sudbury to Hudson Transmission Reliability Project Town: Hudson Town: Hudson Town: Hudson Description: View of Bond installing conduit in segment 1. Facing west.





# Client Name: Eversource Site Location: Sudbury to Hudson Transmission Reliability Project Photo No.: 6 Date: 6-26-2023 Description: View of erosion and washout noted at approximately Sta. #166 rt in segment 3. Recommend repairing erosion, removing deposited sediment, and considering the installation of additional BMPs in this area. Facing east.



# **PHOTOGRAPHIC LOG**

Client Name: Eversource

Site Location: Sudbury to Hudson Transmission **Reliability Project** 

Town: Hudson

Photo No.: 7

Date: 6-26-2023

# Description:

View of construction entrance to segment 4 at Main St. Entrance pad and inlet protection are in good condition and operating properly. Facing east.



# **PHOTOGRAPHIC LOG**

Client Name: Eversource

Site Location: Sudbury to Hudson Transmission **Reliability Project** 

Town: Hudson

Photo No.: 8 Date: 6-26-2023

# Description:

View of ET&L performing grading activities in segment 5. Facing

west.



# **CONSTRUCTION MONITORING REPORT Sudbury to Hudson Transmission Project**



Inspector name(s), title(s) and qualifications: Terry Ramborger (AECOM), Senior Environmental Scientist, CPSS, CPES & PAYS & EACOP) Site Inspector Officers present/falliation(s): Eversource; G. Greene; ET&L & Bond personnel Precipitation/Weather (since last inspection): Mixed, 20-90s Weather conditions (time of inspection & future outlook): Cloudy, 60 - 70s Inspection Location Description (include segment # and stationing): Segments 6-14 & Sudbury Substation.  Storm event info (approx): Start date/time: N/A Duration: N/A Amount of rainfall (inches): N/A  Summary of Activities/Locations Inspected (include segment # and stationing):  Activity noted within Sudbury substation. Bond conducting conduit work within segment 11. Bond conducting manhole work within segments 10 (de-mobing) & 9 (mobing). ET&L conducting backfilling within segment 7.  Inspection Notes:  Any Significant Discharges of Sediment (or other) or Non-Compliance Actions?   Yes   No    Identify presence of stockpiles and document when placed and when removed (week maximum for stockpiles)   Yes   No    Compliance with Previous Observations?   Yes   No    New Corrective Action Recommendations?   Yes   No    New Routine Maintenance Recommendations?   Yes   No    ENVIRONMENTAL COMPLIANCE  Compliant with applicable permits and applicable environmental requirements? YES   NO   If not, explain:  Other Comments & Observations  This SWPPP inspection covers Segments 6-14 & Sudbury substation. Balance of SWPPP inspections  Authorized Signature Date 6-26-23  Authorized Signature Date 6-26-23	☑ Weekly ☐ Storm Event ☐ Other Date: 6-26-23 Time: 6AM-2PM	Project Name:					
Scientist, CPS\$, CPESC, SPWS & EPA (CGP) Site Inspector Others present/affiliation(s): Eversource; G. Greene; ET&L & Bond personnel Project Inception (Include segment # 20-90s Weather conditions (time of inspection & future outlook): Cloudy, 60 - 70s Inspection Location Description (include segment # and stationing): Segments 6-14 & Sudbury Substation.  "Storm event info (approx): Start date/time: N/A Duration: N/A Amount of rainfall (inches): N/A  Summary of Activities/Locations Inspected (include segment # and stationing): Activity noted within Sudbury substation. Bond conducting conduit work within segment 11. Bond conducting manhole work within segments 10 (de-mobing) & 9 (mobing). ET&L conducting backfilling within segment 7.  Inspection Notes:  Any Significant Discharges of Sediment (or other) or Non-Compliance Actions?    Yes	Sudbury to Hudson						
Others present/affiliation(s): Eversource; G. Greene; ET&L & Bond personnel Precipitation/Weather (since last inspection): Mixed, 20-90s Weather conditions (time of inspection & future outlook): Cloudy, 60 - 70s Inspection Location Description (include segment # and stationing): Segments 6-14 & Sudbury Substation.  Storm event info (approx): Start date/time: N/A Duration: N/A Amount of rainfall (inches): N/A  Summary of Activities/Locations Inspected (include segment # and stationing): Activity noted within Sudbury substation. Bond conducting conduit work within segment 11. Bond conducting manhole work within segments 10 (de-mobing) & 9 (mobing). ET&L conducting back/filling within segment 7.  Inspection Notes: Any Significant Discharges of Sediment (or other) or Non-Compliance Actions?    Yes   No  Identify presence of stockpiles and document when placed and when removed (week maximum for stockpiles)   Yes   No  Compliance with Previous Observations?   Yes   No  New Corrective Action Recommendations   Yes   No  New Routine Maintenance Recommendations?   Yes   No  ENVIRONMENTAL COMPLIANCE  Compliant with applicable permits and applicable environmental requirements? YES   NO   If not, explain:  Other Comments & Observations  This SWPPP inspection covers Segments 6-14 & Sudbury substation. Balance of SWPPP inspection-Segments 1-5; all laydown yards in Hudson & Manhole #1 area, Manhole #2 area, Manhole #3 area & Manhole #4 area carried out by Ariel Leclerc.  Authorized Signature Date 6-26-23							
Weather conditions (time of inspection): Marked, 20-90s Inspection Location Description (include segment # and stationing): Segments 6-14 & Sudbury Substation.  *Storm event info (approx): Start date/time: N/A Duration: N/A Amount of rainfall (inches): N/A  Summary of Activities/Locations Inspected (include segment # and stationing):  Activity noted within Sudbury substation. Bond conducting conduit work within segment 11. Bond conducting manhole work within segments 10 (de-mobing) & 9 (mobing). ET&L conducting backfilling within segment 7.  Inspection Notes:  Any Significant Discharges of Sediment (or other) or Non-Compliance Actions?	Others present/affiliation(s): Eversource; G. Greene; ET&L & Bond personnel						
Marlborough, MA   USEPA #:   MAR1003UW	Precipitation/Weather (since last inspection): Mixed, 20-90s						
Substation.  Storm event info (approx): Start date/time: N/A Duration: N/A Amount of rainfall (inches): N/A  Summary of Activities/Locations Inspected (include segment # and stationing): Activity noted within Sudbury substation. Bond conducting conduit work within segment 11. Bond conducting manhole work within segments 10 (de-mobing) & 9 (mobing). ET&L conducting backfilling within segment 7.  Inspection Notes: Any Significant Discharges of Sediment (or other) or Non-Compliance Actions?	, , , , , , , , , , , , , , , , , , , ,						
Summary of Activities/Locations Inspected (include segment # and stationing): Activity noted within Sudbury substation. Bond conducting conduit work within segment 11. Bond conducting manhole work within segments 10 (de-mobing) & 9 (mobing). ET&L conducting backfilling within segment 7.  Inspection Notes: Any Significant Discharges of Sediment (or other) or Non-Compliance Actions?   Yes   No   Identify presence of stockpiles and document when placed and when removed (week maximum for stockpiles)   Yes   No   Compliance with Previous Observations?   Yes   No   New Corrective Action Recommendations   Yes   No   New Routine Maintenance Recommendations?   Yes   No    ENVIRONMENTAL COMPLIANCE Compliant with applicable permits and applicable environmental requirements? YES   NO   If not, explain:							
Activity noted within Sudbury substation. Bond conducting conduit work within segment 11. Bond conducting manhole work within segments 10 (de-mobing) & 9 (mobing). ET&L conducting backfilling within segment 7.  Inspection Notes:  Any Significant Discharges of Sediment (or other) or Non-Compliance Actions?	*Storm event info (approx): Start date/time: <b>N/A</b> Duration: <b>N/A</b> Amount of rainfall (inches): <b>N/A</b>	MAR1003UW					
Activity noted within Sudbury substation. Bond conducting conduit work within segment 11. Bond conducting manhole work within segments 10 (de-mobing) & 9 (mobing). ET&L conducting backfilling within segment 7.  Inspection Notes:  Any Significant Discharges of Sediment (or other) or Non-Compliance Actions?							
Any Significant Discharges of Sediment (or other) or Non-Compliance Actions?	Activity noted within Sudbury substation. Bond conducting conduit work within segment 11. Bo	nd conducting manhole work within					
Any Significant Discharges of Sediment (or other) or Non-Compliance Actions?							
Identify presence of stockpiles and document when placed and when removed (week maximum for stockpiles)							
Compliance with Previous Observations?	Any Significant Discharges of Sediment (or other) or Non-Compliance Actions? ☐ Yes ☐ No						
New Corrective Action Recommendations	Identify presence of stockpiles and document when placed and when removed (week maximum for stockpiles	s) □ Yes ⊠ No					
New Routine Maintenance Recommendations?	Compliance with Previous Observations? ⊠ Yes □ No						
ENVIRONMENTAL COMPLIANCE  Compliant with applicable permits and applicable environmental requirements? YES NO If not, explain:  Other Comments & Observations  This SWPPP inspection covers Segments 6-14 & Sudbury substation. Balance of SWPPP inspection-Segments 1-5; all laydown yards in Hudson & Manhole #1 area, Manhole #2 area, Manhole #3 area & Manhole #4 area carried out by Ariel Leclerc.  Authorized Signature Date 6-26-23	New Corrective Action Recommendations ☐ Yes ☒ No						
Compliant with applicable permits and applicable environmental requirements? YES NO If not, explain:  Other Comments & Observations  This SWPPP inspection covers Segments 6-14 & Sudbury substation. Balance of SWPPP inspection- Segments 1-5; all laydown yards in Hudson & Manhole #1 area, Manhole #2 area, Manhole #3 area &  Manhole #4 area carried out by Ariel Leclerc.  Authorized Signature  Date 6-26-23	New Routine Maintenance Recommendations? ☐ Yes   ☑ No						
Compliant with applicable permits and applicable environmental requirements? YES NO If not, explain:  Other Comments & Observations  This SWPPP inspection covers Segments 6-14 & Sudbury substation. Balance of SWPPP inspection- Segments 1-5; all laydown yards in Hudson & Manhole #1 area, Manhole #2 area, Manhole #3 area &  Manhole #4 area carried out by Ariel Leclerc.  Authorized Signature Date 6-26-23							
Other Comments & Observations  This SWPPP inspection covers Segments 6-14 & Sudbury substation. Balance of SWPPP inspection- Segments 1-5; all laydown yards in Hudson & Manhole #1 area, Manhole #2 area, Manhole #3 area &  Manhole #4 area carried out by Ariel Leclerc.  Authorized Signature Date 6-26-23	ENVIRONMENTAL COMPLIANCE						
This SWPPP inspection covers Segments 6-14 & Sudbury substation. Balance of SWPPP inspection- Segments 1-5; all laydown yards in Hudson & Manhole #1 area, Manhole #2 area, Manhole #3 area & Manhole #4 area carried out by Ariel Leclerc.  Authorized Signature Date 6-26-23	Compliant with applicable permits and applicable environmental requirements? YES ☒ NO ☐ If not, exp	lain:					
Segments 1-5; all laydown yards in Hudson & Manhole #1 area, Manhole #2 area, Manhole #3 area &  Manhole #4 area carried out by Ariel Leclerc.  Date 6-26-23	Other Comments & Observations						
Segments 1-5; all laydown yards in Hudson & Manhole #1 area, Manhole #2 area, Manhole #3 area &  Manhole #4 area carried out by Ariel Leclerc.  Date 6-26-23	This SWPPP inspection covers Segments 6-14 & Sudbury substation. Balance of SWPPP inspection-	Tay Rankorgen					
Date 6-26-23							
	Mannole #4 area carried out by Ariei Lecierc.	· ·					
	I conducted turtle sweeps within segments 5, 6, 7 & 8, with actual work within segments 5-8.	Date 0-20-23					





## **EVERSOURCE PROJECT MANAGER**

Name: Mike Hager

Phone: 508-341-5815 (mobile)

Email: <u>Michael.hager@eversource.com</u>

## **EVERSOURCE ENVIRONMENTAL CONTACT**

Name: Matt Devlin Phone: 508-596-0147

Email: <u>matthew.devlin@eversource.com</u>

# EVERSOURCE CONSTRUCTION

SUPERVISOR

Name: Matt Lagoy Phone: 413-320-8752

Email: <u>matthew.Lagoy@eversource.com</u>

## **ENVIRONMENTAL CONSULTANT**

Primary Contact (Epsilon Associates)

Name: Marc Bergeron (Epsilon

Associates)

Phone: 508-212-0420 (mobile)

Email: mbergeron@epsilonassociates.com

Secondary Contact (SWCA)

Name: Rebecca Weissman (SWCA)

Phone: 339-203-7045

Email: Rebecca.weissman@swca.com

# PRIME CONTRACTOR (BOND)

Name: Matt Stock Phone: 617-512-6766

Email: <u>mstock@bond-civilutility.com</u>

## SUB CONTRACTOR (ET & L Corp.)

Name: Ethan Wilkins
Phone: 978-501-9826
Email: ewilkins@etlcorp.com

Section A – General Information  (If necessary, complete additional inspection reports for each separate inspection location.)						
Inspector Information						
Inspector Name: Terry RamborgerCPSS,CPESC, SPWS & EPA (CGP) Site Inspector	Title: Senior Environmental Scientist					
Company Name: AECOM	Email: terry.ramborger@aecom.com					
Address: 1155 Elm Street #401 Manchester, NH 03101	Phone Number: 603-557-0034					
Inspection	on Details					
Inspection Date: 6-26-23	Inspection Location: Segments 6-14 & Sudbury substation. Balance of SWPPP inspection-Segments 1-5; all laydown yards in Hudson & Manhole #1 area, Manhole #2 area, Manhole #3 area & Manhole #4 area carried out by Ariel Leclerc.					
Inspection Start Time: 6:00AM	Inspection End Time: 2:00PM					
Current Phase of Construction: ROW work; substation work	Weather Conditions During Inspection: Cloudy, 60 - 70s					
Did you determine that any portion of your site was unsafe for inspection per CGP Part 4.5? ☐ Yes ☑ No						
If "Yes," provide the following information:						
Location of unsafe conditions:						
The conditions that prevented you inspecting this location:						
Indicate the required inspection frequency: (Check all that apply. You may be su	bject to different inspection frequencies in different areas of the site.)					
Standard Frequency (CGP Part 4.2):  At least once every 7 calendar days; OR  Once every 14 calendar days and within 24 hours of the occurrence of either:						
<ul> <li>A storm event that produces 0.25 inches or more of rain within a 24-hour period, or</li> <li>A snowmelt discharge from a storm event that produces 3.25 inches or more of snow within a 24-hour period</li> </ul>						
Increased Frequency (CGP Part 4.3.1) (If site discharges to sediment or nutrient-impaired waters or to waters designated as Tier 2, Tier 2.5, or Tier 3):  Once every 7 calendar days and within 24 hours of the occurrence of either:						
<ul> <li>A storm event that produces 0.25 inches or more of rain within a 24-hour period, or</li> <li>A snowmelt discharge from a storm event that produces 3.25 inches or more of snow within a 24-hour period</li> </ul>						

Reduced Frequency (CGP Part 4.4): <u>For stabilized areas</u> : Twice during first month, no more than 14 calendar days apart; then once per month after first month until permit coverage is terminated <u>For stabilized areas on "linear construction sites"</u> : Twice during first month, no more than 14 calendar days apart; then once more within 24 hours of the occurrence of either:
<ul> <li>A storm event that produces 0.25 inches or more of rain within a 24-hour period, or</li> <li>A snowmelt discharge from a storm event that produces 3.25 inches or more of snow within a 24-hour period</li> </ul>
□ For arid, semi-arid, or drought-stricken areas during seasonally dry periods or during drought: Once per month and within 24 hours of the occurrence of either:
<ul> <li>A storm event that produces 0.25 inches or more of rain within a 24-hour period, or</li> <li>A snowmelt discharge from a storm event that produces 3.25 inches or more of snow within a 24-hour period</li> </ul>
☐ For frozen conditions where construction activities are being conducted: Once per month
Was this inspection triggered by a storm event producing 0.25 inches or more of rain within a 24-hour period? ☐ Yes ☒ No
If "Yes," how did you determine whether the storm produced 0.25 inches or more of rain?  On-site rain gauge: N/A  Weather station representative of site.  Weather station location: NOAA, Laurence G Hanscomb Field Airport
Total rainfall amount that triggered the inspection (inches): N/A
Was this inspection triggered by a snowmelt discharge <u>from</u> a <u>storm event producing</u> 3.25 inches <u>or more of snow within a 24-hour period</u> ? ☐ Yes ☒ No
If "Yes," how did you determine whether the storm produced 3.25 inches or more of snow?  On-site rain gauge Weather station representative of site. Weather station location:
Total snowfall amount that triggered the inspection (inches):

	Section B – Condition and Effectiveness of Erosion and Sediment (E&S) Controls (CGP Part 2.2)  (Insert additional rows if needed)						
Type and Location of E&S Control	Conditions Requiring Routine Maintenance? <sup>1</sup>	If "Yes," How Many Times (Including This Occurrence) Has This Condition Been Identified?	Conditions Requiring Corrective Action? <sup>2, 3</sup>	Date on Which Condition First Observed (If Applicable)?	Description of Conditions Observed		
1. Silt fencing at entrance pads throughout.	☐ Yes ⋈ No	N/A	☐ Yes ⊠ No	N/A	Silt fencing installed per the plan & operating properly segments 6-14.		
2. Silt Fencing on ROW in Hudson	☐ Yes ⋈ No	N/A	☐ Yes ☒ No	N/A	Silt fencing is installed and operating properly in segment 6.		
3. Silt Fencing on ROW in Sudbury	☐ Yes ⋈ No	N/A	☐ Yes ☒ No	N/A	Silt fencing is installed and operating properly in segment 7-14.		
Construction entrance pads	☐ Yes ⋈ No	N/A	☐ Yes ⊠ No	N/A	Construction entrance pads are installed per the plan & operating properly in segments 6-14.		
5. Compost filter tubes in Hudson & Sudbury	☐ Yes ☒ No	N/A	☐ Yes ☒ No	N/A	Compost filter tubes pads are installed per the plan & operating properly in segments 6-14.		
5. Floating silt fencing located at segment 13/14 boundary at Bridge 127 in Sudbury	□ Yes ⊠ No	N/A	☐ Yes ⊠ No	N/A	Floating silt fencing installed & operating properly within segments 13/14 at Bridge 127.		
If the same routine maintenance was found to be necessary three or more times for the same control at the same location (including this occurrence), follow the corrective action requirements and record the required information in your corrective action log, or describe here why you believe the specific condition should							

still be addressed as routine maintenance:

<sup>1</sup> Routine maintenance includes minor repairs or other upkeep performed to ensure that the site's stormwater controls remain in effective operating condition, not including significant repairs or the need to install a new or replacement control. Routine maintenance is also required for specific conditions: (1) for perimeter controls, whenever sediment has accumulated to half or more the above-ground height of the control (CGP Part 2.2.3.c.i); (2) where sediment has been tracked-out from the site onto paved roads, sidewalks, or other paved areas (CGP Part 2.2.4.d); (3) for inlet protection measures, when sediment accumulates, the filter becomes clogged, and/or performance is compromised (CGP Part 2.2.10.b); and (4) for sediment basins, as necessary to maintain at least half of the design capacity of the basin (CGP Part 2.2.12.f)

<sup>&</sup>lt;sup>2</sup> Corrective actions are triggered only for specific conditions (CGP Part 5.1):

<sup>1.</sup> A stormwater control needs a significant repair or a new or replacement control is needed, or, in accordance with Part 2.1.4.c, you find it necessary to repeatedly (i.e., three (3) or more times) conduct the same routine maintenance fix to the same control at the same location (unless you document in your inspection report under Part 4.7.1.c that the specific reoccurrence of this same problem should still be addressed as a routine maintenance fix under 2.1.4); or

<sup>2.</sup> A stormwater control necessary to comply with the requirements of this permit was never installed, or was installed incorrectly; or

<sup>3.</sup> Your discharges are not meeting applicable water quality standards; or

<sup>4.</sup> A prohibited discharge has occurred (see CGP Part 1.3); or

<sup>5.</sup> During the discharge from site dewatering activities:

a. The weekly average of your turbidity monitoring results exceeds the 50 NTU benchmark (or alternate benchmark if approved by EPA pursuant to Part 3.3.2.b); or b. You observe or you are informed by EPA, State, or local authorities of the presence of the conditions specified in Part 4.6.3.e.

<sup>3</sup> If a condition on your site requires a corrective action, you must also fill out a corrective action log found at https://www.epa.gov/npdes/construction-general-permit-resources-tools-and-templates. See CGP Part 5.4 for more information.

Section C - Condition and Effectiveness of Pollution Prevention (P2) Practices and Controls (CGP Part 2.3)  (Insert additional rows if needed)						
Type and Location of P2 Practices and Controls	Conditions Requiring Routine Maintenance? <sup>1</sup>	If "Yes," How Many Times (Including This Occurrence) Has This Condition Been Identified?	Conditions Requiring Corrective Action? <sup>2, 3</sup>	Date on Which Condition First Observed (If Applicable)?	Description of Conditions Observed	
Sanitary waste facilities, project wide	□ Yes ⊠ No	N/A	☐ Yes ⋈ No	N/A	No issues noted.	
Sediment tracking/street sweeping	☐ Yes ☒ No	N/A	☐ Yes ⊠ No	N/A	No issues noted.	

If the same routine maintenance was found to be necessary three or more times for the same control at the same location (including this occurrence), follow the corrective action requirements and record the required information in your corrective action log, or describe here why you believe the specific condition should still be addressed as routine maintenance:

Section D – Stabilization of Exposed Soil (CGP Part 2.2.14)  (Insert additional rows if needed)					
Specific Location That Has Been or Will Be Stabilized	Stabilization Method and Applicable Deadline	Stabilization Initiated?	Final Stabilization Criteria Met?	Final Stabilization Photos Taken?	Notes
1.		☐ Yes ☐ No  If "Yes," date initiated:	Yes No  If "Yes," date  criteria met:	☐ Yes ☐ No	
2.		☐ Yes ☐ No  If "Yes," date initiated:	☐ Yes ☐ No  If "Yes," date criteria met:	□ Yes □ No	

3.	☐ Yes ☐ No  If "Yes," date initiated:	☐ Yes ☐ No  If "Yes," date criteria met:	□ Yes □ No	
4.	☐ Yes ☐ No If "Yes," date initiated:	☐ Yes ☐ No If "Yes," date criteria met:	☐ Yes ☐ No	
5.	☐ Yes ☐ No  If "Yes," date initiated:	☐ Yes ☐ No If "Yes," date criteria met:	☐ Yes ☐ No	

	Section E – Description of Discharges (CGP Part 4.6.2)  (Insert additional rows if needed)
Was a discharge (not includin	ng dewatering) occurring from any part of your site at the time of the inspection?⁴ ☐ Yes ☒ No
<ul> <li>The visual quality of the characteristics of pollutants.</li> </ul>	of the discharge, including color; odor; floating, settled, or suspended solids; foam; oil sheen; and other indicators of stormwater collutant characteristics that are visible from your site and attributable to your discharge in receiving waters or in other constructed or
Discharge Location	Observations
1.	
2.	
3.	
4.	
5.	

<sup>&</sup>lt;sup>4</sup> If a dewatering discharge was occurring, you must conduct a dewatering inspection pursuant to CGP Part 4.3.2 and complete a separate dewatering inspection report.

# Section F – Signature and Certification (CGP Part 4.7.2)

"I certify under penalty of law that this document and all attachments were prepared under my direction or supervision in accordance with a system designed to assure that qualified personnel properly gathered and evaluated the information contained therein. Based on my inquiry of the person or persons who manage the system, or those persons directly responsible for gathering the information, the information contained is, to the best of my knowledge and belief, true, accurate, and complete. I have no personal knowledge that the information submitted is other than true, accurate, and complete. I am aware that there are significant penalties for submitting false information, including the possibility of fine and imprisonment for knowing violations."

MANDATORY: Signature of Operator or "Duly Authorized Representative:"				
Signature: To Runborger	Date: 6-26-23			
Printed Name: Terry Ramborger, CPSS,CPESC, SPWS & EPA (CGP) Site Inspector	Affiliation: Senior Environmental Scientist/Compliance Monitor			
OPTIONAL: Signature of Contractor or Subcontractor				
Signature:	Date:			
Printed Name:	Affiliation:			

# Environmental Monitoring Photographs

# **Epsilon**

# **PHOTOGRAPHIC LOG**

Client Name: Eversource

Site Location: Sudbury to Hudson Transmission Reliability Project

Town: Sudbury

Photo No.: 1

Date: 6-26-23

# Description:

Work area within Segment 7, backfilling of historic cattle guard by hand, existing erosion control, looking westward.



# **Epsilon**

# PHOTOGRAPHIC LOG

Client Name: Eversource

Site Location: Sudbury to Hudson Transmission Reliability Project

Town: Sudbury

Photo No.: 2

Date: 6-26-23

# Description:

Work area within Segment 10, Bond removing equipment to move to segment 9, existing erosion control, looking eastward.



# PHOTOGRAPHIC LOG

Client Name: Eversource

Site Location: Sudbury to Hudson Transmission Reliability Project

Town: Sudbury

Photo No.: 3

Date: 6-26-23

Description:

Bond conducting conduit work within segment 11, existing erosion control, looking eastward.



# PHOTOGRAPHIC LOG

Client Name: Eversource

Date: 6-26-23

Site Location: Sudbury to Hudson Transmission Reliability Project

Town: Sudbury

Description:

Photo No.: 4

Work area within segment 9, manhole 19 area, existing erosion control, looking westward.



# $Environmental\,Monitoring\,Photographs$

# Client Name: Eversource Site Location: Sudbury to Hudson Transmission Reliability Project Photo No.: 5 Date: 6-26-23 Description: Work area within segment 12, existing erosion control, looking westward.

# Client Name: Eversource Site Location: Sudbury to Hudson Transmission Reliability Project Photo No.: 6 Date: 6-26-23 Description: Work area within segment 13, existing erosion control, looking eastward.

# PHOTOGRAPHIC LOG

Client Name: Eversource

Site Location: Sudbury to Hudson Transmission

Town: Sudbury

Photo No.: 7

Date: 6-26-23

Description:

Bridge 127 looking into segment 13, existing erosion control, looking westward.



# PHOTOGRAPHIC LOG

Client Name: Eversource

Site Location: Sudbury to Hudson Transmission Reliability Project

Town: Sudbury

Photo No.: 8

Date: 6-26-23

Description:

Bridge 127 looking into segment 14, existing erosion control, looking eastward.



# **CONSTRUCTION MONITORING REPORT Sudbury to Hudson Transmission Project**



☐ Weekly ☐ Storm Event ☐ Other Date: 6-29-2023 Time: 7:00am-3:00pm	Project Name:				
Sudbury to Hudson Transmission Reliability					
Site Inspector  Project					
Others present/affiliation(s): Terry Ramborger (AECOM), Personnel from multiple companies also onsite	Project Location:				
Precipitation/Weather (since last inspection): <b>Mixed</b> , <b>60-80s</b>	Sudbury, Hudson, Stow, and				
Weather conditions (time of inspection & future outlook): Partly cloudy, 60s-80s	Marlborough, MA				
Inspection Location Description (include segment # and stationing): Segments 1-5, all laydown yards	USEPA #:				
(Hudson), and MH#1-MH#5 areas	MAR1003UW				
*Storm event info (approx): Start date/time: <b>6-28-2023 7:00pm</b> Duration: <b>3 hours</b> Amount of rainfall (inches): <b>0.35</b> "					
Summary of Activities/Locations Inspected (include segment # and stationing):					
Conduit and ductbank installation in segment 1; Excavating Wilkins St to MH #5; Ductbank installation at Chestnut St; Grading in segment 5; Activities at laydown yards; Segments 2, 3, and 4 and 5 installation at Chestnut St; Grading in segment 5; Activities at laydown yards; Segments 2, 3, and 4 and 5 installation at Chestnut St; Grading in segment 5; Activities at laydown yards; Segments 2, 3, and 4 and 5 installation at Chestnut St; Grading in segment 5; Activities at laydown yards; Segments 2, 3, and 4 and 5 installation at Chestnut St; Grading in segment 5; Activities at laydown yards; Segments 2, 3, and 4 and 5 installation at Chestnut St; Grading in segment 5; Activities at laydown yards; Segments 2, 3, and 4 and 5 installation at Chestnut St; Grading in segment 5; Activities at laydown yards; Segments 2, 3, and 4 and 5 installation at Chestnut St; Grading in segment 5; Activities at laydown yards; Segments 2, 3, and 4 and 5 installation at Chestnut St; Grading in segment 5; Activities at laydown yards; Segments 2, 3, and 4 and 5 installation at Chestnut St; Grading in segment 5; Activities at laydown yards; Segment 5 installation at Chestnut St; Grading in segment 5 inst					
instantation at one-strate of, ordaning in segment of Activities at layer in Juras, cogniting 2, 0, and 4 to	also inspected.				
Inspection Notes:  Any Significant Discharges of Sediment (or other) or Non-Compliance Actions? ☐ Yes ☒ No					
Any Significant discharges of Sediment (of other) of Non-Compliance Actions:					
Identify presence of stockpiles and document when placed and when removed (week maximum for stockpile	es) □ Yes  ⊠ No				
Compliance with Previous Observations? ☐ Yes ☐ No					
See comments section below.					
New Corrective Action Recommendations? ☐ Yes ☐ No					
New Pouting Maintenance Recommendations? ☐ Voc. ☑ No.					
New Routine Maintenance Recommendations? ☐ Yes   ☑ No					
ENVIRONMENTAL COMPLIANCE					
Compliant with applicable permits and applicable environmental requirements? $\ oxtimes$ Yes $\ oxtimes$ No $\ \ $ If not, expected the second of the seco	olain:				
Other Comments & Observations	- Transis Hope				
-This SWPPP inspection covers Segments 1-5, all laydown yards (Hudson), and MH#1-MH#4 areas.	Trancis Hoey				
Balance of SWPPP inspection- Segments 6-14 and Sudbury Substation carried out by Terry Ramborger (AECOM).	Authorized Signature				
-Repairs to E&S controls are needed in segment 1 (routine maintenance).					
	Date				
	6/29/2023				
	Į.				





## **EVERSOURCE PROJECT MANAGER**

Name: Mike Hager

Phone: 508-341-5815 (mobile)

Email: <u>Michael.hager@eversource.com</u>

## **EVERSOURCE ENVIRONMENTAL CONTACT**

Name: Matt Devlin Phone: 508-596-0147

Email: matthew.devlin@eversource.com

# EVERSOURCE CONSTRUCTION

**SUPERVISOR** 

Name: Matt Lagoy Phone: 413-320-8752

Email: <u>matthew.Lagoy@eversource.com</u>

## **ENVIRONMENTAL CONSULTANT**

Primary Contact (Epsilon Associates)

Name: Marc Bergeron (Epsilon

Associates)

Phone: 508-212-0420 (mobile)

Email: mbergeron@epsilonassociates.com

Secondary Contact (SWCA)

Name: Rebecca Weissman (SWCA)

Phone: 339-203-7045

Email: Rebecca.weissman@swca.com

# PRIME CONTRACTOR (BOND)

Name: Matt Stock Phone: 617-512-6766

Email: <u>mstock@bond-civilutility.com</u>

## SUB CONTRACTOR (ET & L Corp.)

Name: Ethan Wilkins Phone: 978-501-9826

Email: ewilkins@etlcorp.com

Section A – General Information  (If necessary, complete additional inspection reports for each separate inspection location.)				
Inspector	Information			
Inspector Name: Francis Hoey	Title: EPA Certified CGP Compliance Monitor			
Company Name: SWCA Environmental Consultants	Email: francis.hoey@swca.com			
Address: 153 Cordaville Road, Suite 130, Southborough, MA 01772	Phone Number: 413-539-8730			
Inspecti	on Details			
Inspection Date: 6/29/2023	Inspection Location: Segments 1-5, all laydown yards (Hudson), and MH#1-MH#5 areas. Balance of SWPPP inspection- Segments 6-14 and Sudbury Substation carried out by Terry Ramborger (AECOM).			
Inspection Start Time: 7:00am	Inspection End Time: 3:00pm			
Current Phase of Construction: Work at ROW, roads, and laydown yards	Weather Conditions During Inspection: Partly cloudy, 60s-80s			
Did you determine that any portion of your site was unsafe for inspection per CGF	' Part 4.5? □ Yes ⊠ No			
If "Yes," provide the following information:				
Location of unsafe conditions:				
The conditions that prevented you inspecting this location:				
Indicate the required inspection frequency: (Check all that apply. You may be su	bject to different inspection frequencies in different areas of the site.)			
Standard Frequency (CGP Part 4.2):  ☐ At least once every 7 calendar days; OR ☐ Once every 14 calendar days and within 24 hours of the occurrence of either	er:			
<ul> <li>A storm event that produces 0.25 inches or more of rain within a 24-ho</li> <li>A snowmelt discharge from a storm event that produces 3.25 inches o</li> </ul>				
Increased Frequency (CGP Part 4.3.1) (If site discharges to sediment or nutrient-in   ☑ Once every 7 calendar days and within 24 hours of the occurrence of either				
<ul> <li>A storm event that produces 0.25 inches or more of rain within a 24-hou</li> <li>A snowmelt discharge from a storm event that produces 3.25 inches or</li> </ul>				

Reduced Frequency (CGP Part 4.4):
□ For stabilized areas: Twice during first month, no more than 14 calendar days apart; then once per month after first month until permit coverage is terminated □ For stabilized areas on "linear construction sites": Twice during first month, no more than 14 calendar days apart; then once more within 24 hours of the
occurrence of either:
<ul> <li>A storm event that produces 0.25 inches or more of rain within a 24-hour period, or</li> <li>A snowmelt discharge from a storm event that produces 3.25 inches or more of snow within a 24-hour period</li> </ul>
□ For arid, semi-arid, or drought-stricken areas during seasonally dry periods or during drought: Once per month and within 24 hours of the occurrence of either:
<ul> <li>A storm event that produces 0.25 inches or more of rain within a 24-hour period, or</li> <li>A snowmelt discharge from a storm event that produces 3.25 inches or more of snow within a 24-hour period</li> </ul>
☐ For frozen conditions where construction activities are being conducted: Once per month
Was this inspection triggered by a storm event producing 0.25 inches or more of rain within a 24-hour period? ✓ Yes □ No
If "Yes," how did you determine whether the storm produced 0.25 inches or more of rain?  ☑ On-site rain gauge: ☐ Weather station representative of site.
Weather station location:
Total rainfall amount that triggered the inspection (inches): 0.35"
Was this inspection triggered by a snowmelt discharge from a storm event producing 3.25 inches or more of snow within a 24-hour period? $\square$ Yes $\square$ No
If "Yes," how did you determine whether the storm produced 3.25 inches or more of snow?  On-site rain gauge  Weather station representative of site.  Weather station location:
Total snowfall amount that triggered the inspection (inches): N/A

Section B – Condition and Effectiveness of Erosion and Sediment (E&S) Controls (CGP Part 2.2)  (Insert additional rows if needed)					
Type and Location of E&S Control	Conditions Requiring Routine Maintenance? <sup>1</sup>	If "Yes," How Many Times (Including This Occurrence) Has This Condition Been Identified?	Conditions Requiring Corrective Action? <sup>2, 3</sup>	Date on Which Condition First Observed (If Applicable)?	Description of Conditions Observed
Silt Fencing at Entrance     pads throughout	☐ Yes ☒ No	N/A	☐ Yes ☒ No	N/A	Silt fence is installed per the plan at construction entrances throughout.
2. Construction Entrance Pads	☐ Yes ☒ No	N/A	☐ Yes ☒ No	N/A	Construction entrance pads are operating properly.
3. Filter Tubes at MH#1 area at Hudson Power & Light	□ Yes ⊠ No	N/A	☐ Yes ☒ No	N/A	Filter tubes are operating properly.
4. Silt Fencing at laydown yards (25 Stowe Ct and 17 Bonazzoli Avenue)	☐ Yes ☒ No	N/A	☐ Yes ☒ No	N/A	Silt fence is operating properly.
5. Straw Wattles in Hudson	☐ Yes ⊠ No	N/A	☐ Yes ⊠ No	N/A	Straw wattles are operating properly. It is recommended that straw wattles with plastic netting be replaced with biodegradable compost filter tubes (per Eversource requirement).
6. Silt Fencing on ROW in Hudson	⊠ Yes □ No	1	☐ Yes ☒ No	6/19/2023	-Repair silt fence and filter tubes where needed in segment 1 (routine maintenance).
7. Silt Fencing & Filter Tubes in Stow (segment 1 Off Chestnut St)	⊠ Yes □ No	1	☐ Yes ⊠ No	6/19/2023	-Repair silt fence and filter tubes where needed in segment 1 (routine maintenance).
8. Filter Tubes in Hudson	⊠ Yes □ No	1	☐ Yes ⊠ No	6/19/2023	-Repair silt fence and filter tubes where needed in segment 1 (routine maintenance).
9. Inlet protection	□ Yes ⊠ No	N/A	□ Yes ⊠ No	N/A	-Silt sack inlet protection installed in catch basin at Wilkins Street entrance pad & operating properlySilt sack inlet protection installed in catch basins at Main Street entrance pad & operating properlySilt sack inlet protection is installed in catch basins near active work on Forest Ave & operating properly.
10. Turbidity curtain/floating silt fencing in Hudson	☐ Yes ☒ No	N/A	☐ Yes ☒ No	N/A	Floating silt fencing installed & operating properly within segments 2/3 at Bridge 130.

11. Silt fence & Filter Tubes along Forest Ave at MH #4	□ Yes ⊠ No	N/A	☐ Yes ⊠ No	N/A	Silt fence & filter tubes are operating properly.
If the same routine maintenance was found to be necessary three or more times for the same control at the same location (including this occurrence), follow corrective action requirements and record the required information in your corrective action log, or describe here why you believe the specific condition should be addressed as routine maintenance:				,	

<sup>2</sup>Corrective actions are triggered only for specific conditions (CGP Part 5.1):

- 1. A stormwater control needs a significant repair or a new or replacement control is needed, or, in accordance with Part 2.1.4.c, you find it necessary to repeatedly (i.e., three (3) or more times) conduct the same routine maintenance fix to the same control at the same location (unless you document in your inspection report under Part 4.7.1.c that the specific reoccurrence of this same problem should still be addressed as a routine maintenance fix under 2.1.4); or
- 2. A stormwater control necessary to comply with the requirements of this permit was never installed, or was installed incorrectly; or
- 3. Your discharges are not meeting applicable water quality standards; or
- 4. A prohibited discharge has occurred (see CGP Part 1.3); or
- 5. During the discharge from site dewatering activities:
  - a. The weekly average of your turbidity monitoring results exceeds the 50 NTU benchmark (or alternate benchmark if approved by EPA pursuant to Part 3.3.2.b); or
  - b. You observe or you are informed by EPA, State, or local authorities of the presence of the conditions specified in Part 4.6.3.e.

<sup>&</sup>lt;sup>1</sup> Routine maintenance includes minor repairs or other upkeep performed to ensure that the site's stormwater controls remain in effective operating condition, not including significant repairs or the need to install a new or replacement control. Routine maintenance is also required for specific conditions: (1) for perimeter controls, whenever sediment has accumulated to half or more the above-ground height of the control (CGP Part 2.2.3.c.i); (2) where sediment has been tracked-out from the site onto paved roads, sidewalks, or other paved areas (CGP Part 2.2.4.d); (3) for inlet protection measures, when sediment accumulates, the filter becomes clogged, and/or performance is compromised (CGP Part 2.2.10.b); and (4) for sediment basins, as necessary to maintain at least half of the design capacity of the basin (CGP Part 2.2.12.f)

<sup>&</sup>lt;sup>3</sup> If a condition on your site requires a corrective action, you must also fill out a corrective action log found at https://www.epa.gov/npdes/construction-general-permit-resources-tools-and-templates. See CGP Part 5.4 for more information.

Section C – Condition and Effectiveness of Pollution Prevention (P2) Practices and Controls (CGP Part 2.3)  (Insert additional rows if needed)					
Type and Location of P2 Practices and Controls	Conditions Requiring Routine Maintenance? <sup>1</sup>	If "Yes," How Many Times (Including This Occurrence) Has This Condition Been Identified?	Conditions Requiring Corrective Action? <sup>2, 3</sup>	Date on Which Condition First Observed (If Applicable)?	Description of Conditions Observed
Sanitary waste facilities, project wide	☐ Yes ⊠ No	N/A	☐ Yes ⊠ No	N/A	No issues observed.
2. Storage handling of materials	☐ Yes ☒ No	N/A	☐ Yes ⊠ No	N/A	No issues observed.
3. Sediment tracking/street sweeping	☐ Yes ☒ No	N/A	☐ Yes ⊠ No	N/A	No issues observed.
4. Fuel tank (600 gallons) at 555 Main Street laydown yard	☐ Yes ☒ No	N/A	☐ Yes ⊠ No	N/A	No issues observed.

If the same routine maintenance was found to be necessary three or more times for the same control at the same location (including this occurrence), follow the corrective action requirements and record the required information in your corrective action log, or describe here why you believe the specific condition should still be addressed as routine maintenance:

Section D – Stabilization of Exposed Soil (CGP Part 2.2.14)  (Insert additional rows if needed)					
Specific Location That Has Been or Will Be Stabilized	Stabilization Method and Applicable Deadline	Stabilization Initiated?	Final Stabilization Criteria Met?	Final Stabilization Photos Taken?	Notes
1.		☐ Yes ☐ No  If "Yes," date initiated:	☐ Yes ☐ No If "Yes," date criteria met:	☐ Yes ☐ No	
2.		☐ Yes ☐ No  If "Yes," date initiated:	☐ Yes ☐ No  If "Yes," date criteria met:	☐ Yes ☐ No	
3.		☐ Yes ☐ No  If "Yes," date initiated:	☐ Yes ☐ No  If "Yes," date criteria met:	☐ Yes ☐ No	
4.		☐ Yes ☐ No  If "Yes," date initiated:	☐ Yes ☐ No  If "Yes," date criteria met:	☐ Yes ☐ No	
5.		☐ Yes ☐ No  If "Yes," date initiated:	☐ Yes ☐ No If "Yes," date criteria met:	☐ Yes ☐ No	

(Insert additional rows if needed)				
Was a discharge (not includin	g dewatering) occurring from any part of your site at the time of the inspection? $^4  \Box \text{ Yes}  \boxtimes \text{ No}$			
<ul> <li>The visual quality of the characteristics of pollutants.</li> </ul>	f the discharge, including color; odor; floating, settled, or suspended solids; foam; oil sheen; and other indicators of stormwater ollutant characteristics that are visible from your site and attributable to your discharge in receiving waters or in other constructed or			
Discharge Location	Observations			
1.				
2.				
3.				
4.				
5.				

Section E – Description of Discharges (CGP Part 4.6.2)

<sup>&</sup>lt;sup>4</sup> If a dewatering discharge was occurring, you must conduct a dewatering inspection pursuant to CGP Part 4.3.2 and complete a separate dewatering inspection report.

# Section F – Signature and Certification (CGP Part 4.7.2)

"I certify under penalty of law that this document and all attachments were prepared under my direction or supervision in accordance with a system designed to assure that qualified personnel properly gathered and evaluated the information contained therein. Based on my inquiry of the person or persons who manage the system, or those persons directly responsible for gathering the information, the information contained is, to the best of my knowledge and belief, true, accurate, and complete. I have no personal knowledge that the information submitted is other than true, accurate, and complete. I am aware that there are significant penalties for submitting false information, including the possibility of fine and imprisonment for knowing violations."


	-	
MANDATORY: Signature of Operator or "Duly Authorized Representative:"		
Signature: Francis Hoey	Date: 6-29-2023	
Printed Name: Francis Hoey, EPA (CGP) Site Inspector	Affiliation: Compliance Monitor – SWCA, Inc.	
OPTIONAL: Signature of Contractor or Subcontractor		
Signature:	Date:	
Printed Name:	Affiliation:	


# **Environmental Monitoring Photographs**

# Client Name: Eversource Site Location: Sudbury to Hudson Transmission Reliability Project Photo No.: 1 Date: 6-29-2023 Description: View of Bond working near MH #2 on Forest Ave. Facing north.

# Client Name: Eversource Site Location: Sudbury to Hudson Transmission Reliability Project Photo No.: 2 Date: 6-29-2023 Description: View of Bond working on Wilkins St. Facing northeast.

# Client Name: Eversource Site Location: Sudbury to Hudson Transmission Reliability Project Photo No.: 3 Date: 6-29-2023 Description: View of Bond installing conduit in segment 1. Facing east.





View of ET&L installing H-piles at Chestnut St. Facing east.

# PHOTOGRAPHIC LOG

Site Location: Sudbury to Hudson Transmission Reliability Project

Town: Hudson



# Epsilon

# **PHOTOGRAPHIC LOG**

Client Name: Eversource	Site Location: Sudbury to Hudson Transmission	Town: Hudson
	Reliability Project	

Photo No.: 6

Date: 6-29-2023

# **Description:**

View of area where erosion and washout was noted on previous SWPPP report at approximately Sta. #166 rt in segment 3. Crushed stone and silt fence have been installed, erosion has been repaired, and deposited sediment has been removed. Facing east.





#### **PHOTOGRAPHIC LOG**

Client Name: Eversource

Site Location: Sudbury to Hudson Transmission Reliability Project

Town: Hudson

Photo No.: 7

Date: 6-29-2023

#### Description:

View of construction entrance to segment 4 at Main St. Entrance pad and inlet protection are in good condition and operating properly. Facing east.



## Epsilon

#### **PHOTOGRAPHIC LOG**

Client Name: Eversource

Site Location: Sudbury to Hudson Transmission Reliability Project

Town: Hudson

Photo No.: 8 Date: 6-29-2023

#### **Description:**

View of the area where ET&L is performing grading activities in segment 5. Facing west.



# **CONSTRUCTION MONITORING REPORT Sudbury to Hudson Transmission Project**



☐ Weekly		☐ Other	Date: 6-29-23	Time: 6AM-2PM	Project Name:
Inspector nar	ne(s), title(s) and q	ualifications: Terry Ramborg	jer (AECOM), Sen		Sudbury to Hudson Transmission Reliability
Scientist, CPSS, CPESC, SPWS & EPA (CGP) Site Inspector Others present/affiliation(s): Eversource; G. Greene; ET&L & Bond personnel					Project
•	` '	t inspection): Mixed, 20-90s	a zona porconii		Project Location:
Weather cond	ditions (time of insp	pection & future outlook): Clo			Sudbury, Hudson, Stow, and Marlborough, MA
Inspection Lo Substation.	cation Description	(include segment # and station	oning): Segments	6-14 & Sudbury	USEPA #:
		t date/time: 6-28/7PM Duratio 2.33" via NOAA website (H			MAR1003UW
Activity note addressed s	ed within Sudbury edimentation issu		ting conduit work	within segment 11. As a res	ult of an overnight rain event, Bond T&L conducting cultural assistance
Inspection N Any Significa		ediment (or other) or Non-Co	mpliance Actions?	☐ Yes ⊠ No	
Identify prese	ence of stockpiles a	and document when placed as	nd when removed	(week maximum for stockpiles)	☐ Yes
Compliance v	with Previous Obse	ervations? 🛛 Yes 🗆 No			
New Correcti	ve Action Recomm	nendations $\square$ Yes $\boxtimes$ No			
New Routine	Maintenance Reco	ommendations? $\square$ Yes $\square$	] No		
ENVIRONME	NTAL COMPLIAN	ICE			
Compliant wit	h applicable permit	ts and applicable environmen	ital requirements?	YES ⊠ NO □ If not, explai	n:
Other Comm	nents & Observation	ons			
Segments 1-5; all laydown yards in Hudson & Manhole #1 area, Manhole #2 area, Manhole #3 area & Manhole #4 area carried out by Frank Hoey.				lance of SWPPP inspection-	Tay Rundorgen
	⋅5; aİl laydown yar	rds in Hudson & Manhole #			Tog Runborgue  Authorized Signature
	⋅5; aİl laydown yar	rds in Hudson & Manhole #			
Manhole #4	-5; all laydown yar area carried out b	rds in Hudson & Manhole #	1 area, Manhole ≇	#2 area, Manhole #3 area &	Authorized Signature
I conducted Erosion consides of the project person 10:30 AM. Osedimentatic sq.ft.). Off the sedimentatic At approximato repair concontrols, clewetlands addimessages fr	5; all laydown yar area carried out by turtle sweeps with trols were comprowork area, as a reonnel at 10:15 AM off the east side of the west side of the west side of the trols & remove the trols & remove the trols & remove the trols & remove the trols & remove the trols out the wetle jacent to both side om Bond & mysel	rds in Hudson & Manhole # y Frank Hoey.  hin segments 5, 6, 7 & 8, wi  pmised within segment 11 ( esult of the overnight rainst  Call to Sudbury Conserva  the work area the existing ope into an adjacent wetlan e work area the existing ercope into an adjacent wetlan	th actual work with actual work with actual work with approximate station. Issue noted ation Commission erosion controls with the controls were in the controls were installed and & enhanced showing work controls were installed and controls were and controls were installed and controls were installed and contr	#2 area, Manhole #3 area & thin segments 5 & 8. ion# 577+25) along both I at 10:10 AM. Text to In Agent (Lori Capone) at were compromised and act approximately 600 are compromised and act approximately 50 sq.ft.). id) on-site, formulated plan ought in new erosion ad. By 1:45 PM both d erosion installed. Text	Authorized Signature

# **CONSTRUCTION MONITORING REPORT Sudbury to Hudson Transmission Project**



#### **EVERSOURCE PROJECT MANAGER**

Name: Mike Hager

Phone: 508-341-5815 (mobile)

Email: <u>Michael.hager@eversource.com</u>

#### **EVERSOURCE ENVIRONMENTAL CONTACT**

Name: Matt Devlin Phone: 508-596-0147

Email: <u>matthew.devlin@eversource.com</u>

#### EVERSOURCE CONSTRUCTION

**SUPERVISOR** 

Name: Matt Lagoy Phone: 413-320-8752

Email: matthew.Lagoy@eversource.com

#### **ENVIRONMENTAL CONSULTANT**

Primary Contact (Epsilon Associates)

Name: Marc Bergeron (Epsilon

Associates)

Phone: 508-212-0420 (mobile)

Email: <u>mbergeron@epsilonassociates.com</u>

Secondary Contact (SWCA)

Name: Rebecca Weissman (SWCA)

Phone: 339-203-7045

Email: Rebecca.weissman@swca.com

#### PRIME CONTRACTOR (BOND)

Name: Matt Stock Phone: 617-512-6766

Email: <u>mstock@bond-civilutility.com</u>

#### SUB CONTRACTOR (ET & L Corp.)

Name: Ethan Wilkins
Phone: 978-501-9826
Email: ewilkins@etlcorp.com

	neral Information reports for each separate inspection location.)		
Inspector Information			
Inspector Name: Terry RamborgerCPSS,CPESC, SPWS & EPA (CGP) Site Inspector	Title: Senior Environmental Scientist		
Company Name: AECOM	Email: terry.ramborger@aecom.com		
Address: 1155 Elm Street #401 Manchester, NH 03101	Phone Number: 603-557-0034		
Inspection	on Details		
Inspection Date: 6-29-23	Inspection Location: Segments 6-14 & Sudbury substation. Balance of SWPPP inspection-Segments 1-5; all laydown yards in Hudson & Manhole #1 area, Manhole #2 area, Manhole #3 area & Manhole #4 area carried out by Frank Hoey.		
Inspection Start Time: 6:00AM	Inspection End Time: 2:00PM		
Current Phase of Construction: ROW work; substation work	Weather Conditions During Inspection: Cloudy, 60 - 70s		
Did you determine that any portion of your site was unsafe for inspection per CGP Part 4.5? ☐ Yes ☑ No			
If "Yes," provide the following information:			
Location of unsafe conditions:			
The conditions that prevented you inspecting this location:			
Indicate the required inspection frequency: (Check all that apply. You may be su	ibject to different inspection frequencies in different areas of the site.)		
Standard Frequency (CGP Part 4.2):  ☐ At least once every 7 calendar days; OR ☐ Once every 14 calendar days and within 24 hours of the occurrence of either	er:		
<ul> <li>A storm event that produces 0.25 inches or more of rain within a 24-hore</li> <li>A snowmelt discharge from a storm event that produces 3.25 inches or</li> </ul>			
Increased Frequency (CGP Part 4.3.1) (If site discharges to sediment or nutrient-im  ☐ Once every 7 calendar days and within 24 hours of the occurrence of either			
<ul> <li>A storm event that produces 0.25 inches or more of rain within a 24-hou</li> <li>A snowmelt discharge from a storm event that produces 3.25 inches or</li> </ul>			

Reduced Frequency (CGP Part 4.4): <u>For stabilized areas</u> : Twice during first month, no more than 14 calendar days apart; then once per month after first month until permit coverage is terminated <u>For stabilized areas on "linear construction sites"</u> : Twice during first month, no more than 14 calendar days apart; then once more within 24 hours of the occurrence of either:
<ul> <li>A storm event that produces 0.25 inches or more of rain within a 24-hour period, or</li> <li>A snowmelt discharge from a storm event that produces 3.25 inches or more of snow within a 24-hour period</li> </ul>
For arid, semi-arid, or drought-stricken areas during seasonally dry periods or during drought: Once per month and within 24 hours of the occurrence of either:
<ul> <li>A storm event that produces 0.25 inches or more of rain within a 24-hour period, or</li> <li>A snowmelt discharge from a storm event that produces 3.25 inches or more of snow within a 24-hour period</li> </ul>
☐ For frozen conditions where construction activities are being conducted: Once per month
Was this inspection triggered by a storm event producing 0.25 inches or more of rain within a 24-hour period?   ☐ Yes ☐ No
<ul> <li>If "Yes," how did you determine whether the storm produced 0.25 inches or more of rain?</li> <li>☑ On-site rain gauge: 0.35"</li> <li>☑ Weather station representative of site.</li> <li>Weather station location: NOAA, Laurence G Hanscomb Field Airport - 2.33"</li> </ul>
Total rainfall amount that triggered the inspection (inches): 0.25" +
Was this inspection triggered by a snowmelt discharge <u>from</u> a <u>storm event producing</u> 3.25 inches <u>or more of snow within a 24-hour period</u> ? ☐ Yes ☒ No
If "Yes," how did you determine whether the storm produced 3.25 inches or more of snow?  On-site rain gauge  Weather station representative of site.  Weather station location:
Total snowfall amount that triggered the inspection (inches):

Section B – Condition and Effectiveness of Erosion and Sediment (E&S) Controls (CGP Part 2.2)  (Insert additional rows if needed)					
Type and Location of E&S Control	Conditions Requiring Routine Maintenance? <sup>1</sup>	If "Yes," How Many Times (Including This Occurrence) Has This Condition Been Identified?	Conditions Requiring Corrective Action? <sup>2, 3</sup>	Date on Which Condition First Observed (If Applicable)?	Description of Conditions Observed
1. Silt fencing at entrance pads throughout.	☐ Yes ⋈ No	N/A	☐ Yes ☒ No	N/A	Silt fencing installed per the plan & operating properly segments 6-14.
2. Silt Fencing on ROW in Hudson	☐ Yes ⋈ No	N/A	☐ Yes ☒ No	N/A	Silt fencing is installed and operating properly in segment 6.
3. Silt Fencing on ROW in Sudbury	☐ Yes ⋈ No	N/A	☐ Yes ☒ No	N/A	Silt fencing is installed and operating properly in segment 7-14.
Construction entrance pads	☐ Yes ⋈ No	N/A	☐ Yes ☒ No	N/A	Construction entrance pads are installed per the plan & operating properly in segments 6-14.
5. Compost filter tubes in Hudson & Sudbury	☐ Yes ☒ No	N/A	☐ Yes ☒ No	N/A	Compost filter tubes pads are installed per the plan & operating properly in segments 6-14.
5. Floating silt fencing located at segment 13/14 boundary at Bridge 127 in Sudbury	□ Yes ⊠ No	N/A	☐ Yes ⊠ No	N/A	Floating silt fencing installed & operating properly within segments 13/14 at Bridge 127.
If the same routine mainten					re location (including this occurrence), follow the re why you believe the specific condition should

still be addressed as routine maintenance:

<sup>1</sup> Routine maintenance includes minor repairs or other upkeep performed to ensure that the site's stormwater controls remain in effective operating condition, not including significant repairs or the need to install a new or replacement control. Routine maintenance is also required for specific conditions: (1) for perimeter controls, whenever sediment has accumulated to half or more the above-ground height of the control (CGP Part 2.2.3.c.i); (2) where sediment has been tracked-out from the site onto paved roads, sidewalks, or other paved areas (CGP Part 2.2.4.d); (3) for inlet protection measures, when sediment accumulates, the filter becomes clogged, and/or performance is compromised (CGP Part 2.2.10.b); and (4) for sediment basins, as necessary to maintain at least half of the design capacity of the basin (CGP Part 2.2.12.f)

<sup>&</sup>lt;sup>2</sup> Corrective actions are triggered only for specific conditions (CGP Part 5.1):

<sup>1.</sup> A stormwater control needs a significant repair or a new or replacement control is needed, or, in accordance with Part 2.1.4.c, you find it necessary to repeatedly (i.e., three (3) or more times) conduct the same routine maintenance fix to the same control at the same location (unless you document in your inspection report under Part 4.7.1.c that the specific reoccurrence of this same problem should still be addressed as a routine maintenance fix under 2.1.4); or

<sup>2.</sup> A stormwater control necessary to comply with the requirements of this permit was never installed, or was installed incorrectly; or

<sup>3.</sup> Your discharges are not meeting applicable water quality standards; or

<sup>4.</sup> A prohibited discharge has occurred (see CGP Part 1.3); or

<sup>5.</sup> During the discharge from site dewatering activities:

a. The weekly average of your turbidity monitoring results exceeds the 50 NTU benchmark (or alternate benchmark if approved by EPA pursuant to Part 3.3.2.b); or b. You observe or you are informed by EPA, State, or local authorities of the presence of the conditions specified in Part 4.6.3.e.

<sup>3</sup> If a condition on your site requires a corrective action, you must also fill out a corrective action log found at https://www.epa.gov/npdes/construction-general-permit-resources-tools-and-templates. See CGP Part 5.4 for more information.

Section C - Condition and Effectiveness of Pollution Prevention (P2) Practices and Controls (CGP Part 2.3)  (Insert additional rows if needed)					
Type and Location of P2 Practices and Controls	Conditions Requiring Routine Maintenance? <sup>1</sup>	If "Yes," How Many Times (Including This Occurrence) Has This Condition Been Identified?	Conditions Requiring Corrective Action? <sup>2, 3</sup>	Date on Which Condition First Observed (If Applicable)?	Description of Conditions Observed
Sanitary waste facilities, project wide	□ Yes ⊠ No	N/A	☐ Yes ⊠ No	N/A	No issues noted.
Sediment tracking/street sweeping	☐ Yes ☒ No	N/A	☐ Yes ⊠ No	N/A	No issues noted.

If the same routine maintenance was found to be necessary three or more times for the same control at the same location (including this occurrence), follow the corrective action requirements and record the required information in your corrective action log, or describe here why you believe the specific condition should still be addressed as routine maintenance:

Section D – Stabilization of Exposed Soil (CGP Part 2.2.14)  (Insert additional rows if needed)					
Specific Location That Has Been or Will Be Stabilized	Stabilization Method and Applicable Deadline	Stabilization Initiated?	Final Stabilization Criteria Met?	Final Stabilization Photos Taken?	Notes
1.		☐ Yes ☐ No  If "Yes," date initiated:	Yes No  If "Yes," date  criteria met:	☐ Yes ☐ No	
2.		☐ Yes ☐ No  If "Yes," date initiated:	☐ Yes ☐ No  If "Yes," date criteria met:	□ Yes □ No	

3.	☐ Yes ☐ No  If "Yes," date initiated:	☐ Yes ☐ No  If "Yes," date criteria met:	□ Yes □ No	
4.	☐ Yes ☐ No If "Yes," date initiated:	☐ Yes ☐ No If "Yes," date criteria met:	☐ Yes ☐ No	
5.	☐ Yes ☐ No  If "Yes," date initiated:	☐ Yes ☐ No If "Yes," date criteria met:	☐ Yes ☐ No	

Section E – Description of Discharges (CGP Part 4.6.2) (Insert additional rows if needed)	
las a discharge (not including dewatering) occurring from any part of your site at the time of the inspection?4	□ No

If "Yes," for each point of discharge, document the following:

- The visual quality of the discharge.
- The characteristics of the discharge, including color; odor; floating, settled, or suspended solids; foam; oil sheen; and other indicators of stormwater pollutants.
- Signs of the above pollutant characteristics that are visible from your site and attributable to your discharge in receiving waters or in other constructed or natural site drainage features.

Discharge Location	Observations
1. Segment 11 @ approximate Sta# 577+25	Erosion controls were compromised within segment 11 (approximate station# 577+25) along both sides of the work area, as a result of the overnight rainstorm. Off the east side of the work area the existing erosion controls were compromised and sedimentation flowed downslope into an adjacent wetland (estimated impact approximately 600 sq.ft.). Off the west side of the work area the existing erosion controls were compromised and sedimentation flowed downslope into an adjacent wetland (estimated impact approximately 50 sq.ft.).
2.	
3.	
4.	
5.	

<sup>&</sup>lt;sup>4</sup> If a dewatering discharge was occurring, you must conduct a dewatering inspection pursuant to CGP Part 4.3.2 and complete a separate dewatering inspection report.

#### Section F – Signature and Certification (CGP Part 4.7.2)

"I certify under penalty of law that this document and all attachments were prepared under my direction or supervision in accordance with a system designed to assure that qualified personnel properly gathered and evaluated the information contained therein. Based on my inquiry of the person or persons who manage the system, or those persons directly responsible for gathering the information, the information contained is, to the best of my knowledge and belief, true, accurate, and complete. I have no personal knowledge that the information submitted is other than true, accurate, and complete. I am aware that there are significant penalties for submitting false information, including the possibility of fine and imprisonment for knowing violations."

MANDATORY: Signature of Operator or "Duly Authorized Representative:"		
Signature: To Rundorgen	Date: 6-29-23	
Printed Name: Terry Ramborger, CPSS,CPESC, SPWS & EPA (CGP) Site Inspector	Affiliation: Senior Environmental Scientist/Compliance Monitor	
OPTIONAL: Signature of Contractor or Subcontractor		
Signature:	Date:	
Printed Name:	Affiliation:	

### Environmental Monitoring Photographs

# Epsilon

#### PHOTOGRAPHIC LOG

Client Name: Eversource

Site Location: Sudbury to Hudson Transmission Reliability Project

Town: Sudbury

Photo No.: 1

Date: 6-29-23

#### Description:

Work area within Segment 9, installing manhole 19, lower half in trench & upper half to be installed, looking westward.



# **Epsilon**

### PHOTOGRAPHIC LOG

Client Name: Eversource

Site Location: Sudbury to Hudson Transmission Reliability Project

Town: Sudbury

Photo No.: 2

Date: 6-29-23

#### Description:

Segment 9, Bond moving equipment (trench box) to manhole 18 area within segment 9, looking westward.



## **Epsilon**

#### PHOTOGRAPHIC LOG

Client Name: Eversource

Site Location: Sudbury to Hudson Transmission Reliability Project

Town: Sudbury

Photo No.: 3

Date: 6-29-23

#### Description:

ET&L assisting Commonwealth Heritage in exposing cultural resources (railroad features) within segment 11, existing erosion control, looking westward.



# **Epsilon**

#### PHOTOGRAPHIC LOG

Client Name: Eversource

Site Location: Sudbury to Hudson Transmission Reliability Project

Town: Sudbury

Photo No.: 4 Da

Date: 6-29-23

#### Description:

Compromised erosion controls within segment 11 at approximate Sta# 577+25 off the eastern side of the work area, looking eastward.



### Environmental Monitoring Photographs

### PHOTOGRAPHIC LOG

Client Name: Eversource

Site Location: Sudbury to Hudson Transmission Reliability Project

Town: Sudbury

Photo No.: 5

Date: 6-29-23

#### Description:

Wetland area off eastern side of work area at approximate Sta# 577+25 following sedimentation removal, looking southward.



## Epsilon

### PHOTOGRAPHIC LOG

Client Name: Eversource

Site Location: Sudbury to Hudson Transmission

Town: Sudbury

Photo No.: 6 Date: 6-29-23

#### Description:

Compromised erosion controls within segment 11 at approximate Sta# 577+25 off the western side of the work area, looking westward.



#### PHOTOGRAPHIC LOG

Client Name: Eversource

Site Location: Sudbury to Hudson Transmission Reliability Project

Town: Sudbury

Photo No.: 7

Date: 6-29-23

Description:

Newly installed erosion control on eastern side of work area at Sta# 577+25 within segment 11, looking eastward.



#### PHOTOGRAPHIC LOG

Client Name: Eversource

Site Location: Sudbury to Hudson Transmission Reliability Project

Town: Sudbury

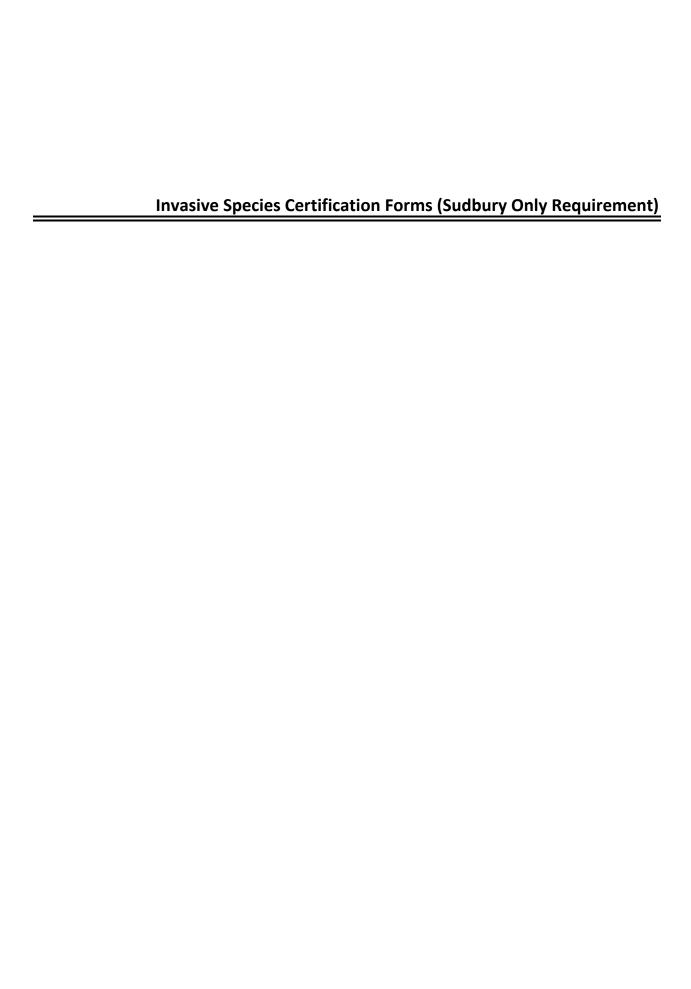
Photo No.: 8

Date: 6-29-23

Description:

Newly installed erosion control on western side of work area at Sta# 577+25 within segment 11, looking westward. One last compost filter tube to be installed (right of photo) on 6-30-2023.





HUUSON -> SEG 10

#### Sudbury to Hudson Transmission Reliability Project Town of Sudbury

#### CERTIFICATION FORM FOR INVASIVE SPECIES CONTROL

Certain permit conditions in the Sudbury Conservation Commission Order of Conditions issued for the Project require all equipment, including timber mats to be cleaned and certified invasive species free, prior to entering the site. Such certification shall be provided to the Commission prior to commencement of mobilization into the site and when equipment is remobilized within the Project site. Therefore a Condition of Contracts for the Prime Contractor, any Subcontractors, and any equipment or mat vendors shall be required to Certify their equipment? (each piece of equipment used on site) as 'clean's.

E.T. &L eo 2P (name of firm) hereby Certifies that

ETHAN WILKINS (printed name)

E.T. & L. CORP (Firm)

9 V	(equipment ID tag or #) meets the following
1.	before entry on to the job site, has been sufficiently cleaned to remove all accumulated mud, debris plant fragments, and detritus that could harbor seeds, roots, or plant fragments of so-called invasive plant species; and
2.	that equipment deployed in areas of invasive species (as identified in project plans) shall be cleaned prior to redeployment.

The signed original of this form one for each piece of equipment (or lot<sup>9</sup> of mats)} is to be given to the Eversource Construction Supervisor assigned to the project.

SUPER

<sup>7</sup> Equipment may include, but <u>is not</u> limited to bulldozers, excavators, backhoes, bucket trucks (tracked or wheeled), pulling equipment, concrete trucks, compressors, drilling equipment, and mats (composite, wood, or other materials).

With regard to invasive species, the definition of clean means free of accumulated mud, debris, plant fragments, and detritus that could harbor seeds, roots, or plant fragments of so-called invasive plant species.

Lot of mats is the number of mats that may be transported by one forwarder/truck at a time.

HUDSON -> SEG 18 7 SEG 14

### Sudbury to Hudson Transmission Reliability Project Town of Sudbury

#### CERTIFICATION FORM FOR INVASIVE SPECIES CONTROL

Certain permit conditions in the Sudbury Conservation Commission Order of Conditions issued for the Project require all equipment, including timber mats to be cleaned and certified invasive species free, prior to entering the site. Such certification snall be provided to the Commission prior to commencement of mobilization into the site and when equipment is remobilized within the Project site. Therefore a Condition of Contracts for the Prime Contractor, any Subcontractors, and any equipment or mat vendors shall be required to Certify their equipment [each piece of equipment used on site] as 'clean's.

(name of firm) hereby Certifies that

E.T. EL. CERP

Vor	(make, model, and/or type)
	BEAS
	(equipment ID tag or #) meets the following
1.	before entry on to the job site, has been sufficiently cleaned to remove all accumulated mud, debri plant fragments, and detritus that could harbor seeds, roots, or plant fragments of so-called invasiv plant species; and
2.	that equipment deployed in areas of invasive species (as identified in project plans) shall be cleaned prior to redeployment.
2	M. Colog (signed) 6/39/33 (dated)

The signed original of this form one for each piece of equipment (or lot\* of mats)} is to be given to the Eversource Construction Supervisor assigned to the project.

Equipment may include, but is not limited to buildozers, excavators, packhoes, bucket trucks (tracked or wheeled), pulling equipment, concrete trucks, compressors, drilling equipment, and mats (composite, wood, or other materials).

With regard to invasive species, the definition of clean means free of accumulated mud, debris, plant fragments, and detritus that could harbor seeds, roots, or plant fragments of so-called invasive plant species.

Lot of mats is the number of mats that may be transported by one forwarder/truck at a time.

HUDSON -> SEY 1

#### Sudbury to Hudson Transmission Reliability Project Town of Sudbury

#### CERTIFICATION FORM FOR INVASIVE SPECIES CONTROL

Certain permit conditions in the Sudbury Conservation Commission Order of Conditions issued for the Project require all equipment, including timber mats to be cleaned and certified invasive species free, prior to entering the site. Such certification shall be provided to the Commission prior to commencement of mobilization into the site and when equipment is remobilized within the Project site. Therefore a Condition of Contracts for the Prime Contractor, any Subcontractors, and any equipment or mat vendors shall be required to Certify their equipment? {each piece of equipment used on site} as 'clean's.

E.T. &L. CORP	(name of firm) hereby Certifies that
VOLVO 180 RUBBER	LTIRE.
	(make, model, and/or type)
BEDS	
	(equipment ID tag or #) meets the following

- before entry on to the job site, has been sufficiently cleaned to remove all accumulated mud, debris, plant fragments, and detritus that could harbor seeds, roots, or plant fragments of so-called invasive plant species; and
- that equipment deployed in areas of invasive species (as identified in project plans) shall be cleaned prior to redeployment.

THAN WILLIAS (printed name) STREE (title)

E.T. EL CORP (Firm)

The signed original of this form one for each piece of equipment (or lot<sup>9</sup> of mats)} is to be given to the Eversource Construction Supervisor assigned to the project.

<sup>7</sup> Equipment may include, but <u>is not</u> limited to bulldozers, excavators, backhoes, bucket trucks (tracked or wheeled), pulling equipment, concrete trucks, compressors, drilling equipment, and mats (composite, wood, or other materials).

With regard to invasive species, the definition of clean means free of accumulated mud, debris, plant fragments, and detritus that could harbor seeds, roots, or plant fragments of so-called invasive plant species.

Lot of mats is the number of mats that may be transported by one forwarder/truck at a time.

Sudbury to Hudson Transmission Reliability Project
Town of Sudbury

### **CERTIFICATION FORM FOR INVASIVE SPECIES CONTROL**

Certain permit conditions in the Sudbury Conservation Commission Order of Conditions issued for the Project require all equipment, including timber mats to be cleaned and certified invasive species free, prior to entering the site. Such certification shall be provided to the Commission prior to commencement of mobilization into the site and when equipment is remobilized within the Project site. Therefore a Condition of Contracts for the Prime Contractor, any Subcontractors, and any equipment or mat vendors shall be required to Certify their equipment<sup>7</sup> {each piece of equipment used on site} as 'clean'<sup>8</sup>.

Bond Civil Ohilly
(hame of firm) hereby Certifies that

CAT 335 EX

(make, model, and/or type)

EX-0038

(equipment ID tag or #) meets the following

- before entry on to the job site, has been sufficiently cleaned to remove all accumulated mud, debris, plant fragments, and detritus that could harbor seeds, roots, or plant fragments of so-called invasive plant species; and
- that equipment deployed in areas of invasive species (as identified in project plans) shall be cleaned prior to redeployment.

(signed) 6/36/3 (dated)

Matt State (printed name) Super (title)

Bond (Firm)

The signed original of this form one for each piece of equipment (or lot<sup>9</sup> of mats)} is to be given to the Eversource Construction Supervisor assigned to the project.

Equipment may include, but <u>is not</u> limited to bulldozers, excavators, backhoes, bucket trucks (tracked or wheeled), pulling equipment, concrete trucks, compressors, drilling equipment, and mats (composite, wood, or other materials).

With regard to invasive species, the definition of clean means free of accumulated mud, debris, plant fragments, and detritus that could harbor seeds, roots, or plant fragments of so-called invasive plant species.

<sup>&</sup>lt;sup>9</sup> Lot of mats is the number of mats that may be transported by one forwarder/truck at a time.

Sudbury to Hudson Transmission Reliability Project
Town of Sudbury

### CERTIFICATION FORM FOR INVASIVE SPECIES CONTROL

Certain permit conditions in the Sudbury Conservation Commission Order of Conditions issued for the Project require all equipment, including timber mats to be cleaned and certified invasive species free, prior to entering the site. Such certification shall be provided to the Commission prior to commencement of mobilization into the site and when equipment is remobilized within the Project site. Therefore a Condition of Contracts for the Prime Contractor, any Subcontractors, and any equipment or mat vendors shall be required to Certify their equipment? {each piece of equipment used on site} as 'clean'8.

Bond Civil Util	14
	aname of firm) hereby ( ortifies that
(4) Crose mats	
	(make, model, and/or type)
	(equipment ID tag or #) meets the following

- before entry on to the job site, has been sufficiently cleaned to remove all accumulated mud, debris, plant fragments, and detritus that could harbor seeds, roots, or plant fragments of so-called invasive plant species; and
- 2. that equipment deployed in areas of invasive species (as identified in project plans) shall be cleaned prior to redeployment.

Sond (signed)

Matt Start (printed name)

Bond (Firm)

(signed)

6/46/4 Adated)

Super (title)

The signed original of this form one for each piece of equipment (or lot<sup>9</sup> of mats)) is to be given to the **Eversource** Construction Supervisor assigned to the project.

Equipment may include, but <u>is not</u> limited to bulldozers, excavators, backhoes, bucket trucks (tracked or wheeled), pulling equipment, concrete trucks, compressors, drilling equipment, and mats (composite, wood, or other materials).

With regard to invasive species, the definition of clean means free of accumulated mud, debris, plant fragments, and detritus that could harbor seeds, roots, or plant fragments of so-called invasive plant species.

<sup>&</sup>lt;sup>9</sup> Lot of mats is the number of mats that may be transported by one forwarder/truck at a time.