EVERS=URCE

Weekly Environmental Compliance Summary

Project Name:

Sudbury to Hudson Transmission Reliability Project (USEPA Tracking # MAR1003UW)

Project Location:

Sudbury, Hudson, and Stow, MA

Week of: November 20, 2023 to November 24, 2023

Summary of Activities Completed:

- Substation Work- Civil construction is now complete. Equipment and cable installation in progress.
- Cut & fill/Grading/Gravel Install
 - o Horse Pond to Union in Sudbury
- Installation of manholes and conduit
 - o All manholes have been installed. Handhole installation in progress in various locations.
 - o Conduit between MH #20 and MH #21 (Peakham to Horse Pond)
 - Conduit between MH #21 and MH #22 (Horse Pond to Union)
 - Conduit between MH #24 and MH #25 (Union to Boston Post)
 - Conduit between MH #25 and MH #26 (Boston Post to Bridge 127)
 - o Conduit between MH #26 and MH #27 (Bridge 127 to Sudbury Substation)
- Bridge 127 Work (Sudbury)
 - No work completed this week
- Bridge 128 Work (Sudbury)
 - No work completed this week
- Bridge 130 work (Hudson)
 - o Form and pour abutment footings and stem walls (segment 3)
- Invasive species removal in Hudson and Sudbury

Active Work Areas Being Inspected:

- Sudbury Substation (Boston Post Road)
- Hudson Laydown Yards (555 Main Street and 17 Bonnazzoli Avenue and Stowe Court)
- All Construction Entrances (all along MBTA ROW now installed)
- Segments with erosion controls (all segments)
- All cut & fill activities (see above)
- All MH and conduit work (see above)
- All bridge work (see above)

Upcoming Work Activities for Next Three Weeks (11/20/2023 through 12/08/2023)


- Sudbury Substation Work- Equipment and cable installation (Eversource)
- Grading and site work in Sudbury- Cut & fill and gravel install in segment 11 (Horse Pond to Union)
- Grading and site work in Hudson- Swale redesign in segment 5 (Parmenter to White Pond)
- Conduit work in Sudbury ROW- MH #20 MH #21 (Peakham to Horse Pond), MH #21- MH #22 (Horse Pond to Union), MH #24- MH #25 (segments 11 and 12, Horse Pond to Boston Post Rd), MH #25- MH #26 (Boston Post Rd to Bridge 127), and MH #26- Sudbury Substation (Bridge 127 to Sudbury Substation)
- Bridge 127 work to continue
- Bridge 128 work to continue
- Bridge 130 work to continue
- Hydroseed in segments 2-5 (Chestnut St to White Pond Rd in Hudson)
- Invasive species removal in Hudson and Sudbury
- General roadwork on Wilkins and Forest Ave (line striping, mastic manholes, blow mule tape)

Distribution List

Lori Capone, Sudbury Conservation Agent Kathy Sferra, Stow Conservation Agent Pam Helinek, Hudson Conservation Agent Adam Duchesneau, Sudbury Planning Director Paul McKinlay, Weston and Sampson Denise Bartone, Eversource Matt Devlin, Eversource Matt Lagoy, Eversource Winicius Ludovico, Eversource David Couette, PARE Corp. Denise Dembkoski, Stow Town Adminstrator Rob Tomasso, PARE Corp.

Bill Cooper, Entrustol
Jason Languedoc, BOND
Matt Stock, BOND
Matt Stordy, BOND
Matt Stordy, BOND
Rebecca Weissman, SWCA
Ariel Leclerc, SWCA
Alison Holmes, SWCA
Megan Aconfora, Eversource
Darren Ducharme, ET&L
Jeff Polidor, HWG
Paul Orr, PARE Corp.
Ethan Wilkins, ET&L

David Klinch, Epsilon
Marty Dudek, CHG
Polina Safran, SWCA
Terry Ramborger, AECOM
Scott Egan, AECOM
Josh Surrette, Epsilon
Brianna Germain, Eversource
Miles Lang-Kennedy, Eversource
Mark Richardson, ET&L
Janet Carter Bernardi, HWG
Jake Matys, ET&L





	По: г :	P 0"	D 1 11 00 00	T: =4.14.0D14	Project Name:
☐ Weekly	☐ Storm Event	☑ Other	Date: 11-20-23	Time: 7AM-3PM	Sudbury to Hudson
Inspector nar Inspector	ne(s), title(s) and q	ualifications: Ma	ry Toner (AECOM), Biologist I	, EPA (CGP) Site	Transmission Reliability Project
•	nt/affiliation(s): Bon	•			Project Location:
	Weather (since last	. ,	•		Sudbury, Hudson, Stow, and
	•		outlook): Sunny, 30s at # and stationing): Segments *	1 6: all laydown yarda	Marlborough, MA
			oli); & work areas around man		USEPA #:
Avenue.			•		MAR1003UW
*Storm event	info (approx): Start	date/time: N/A	Duration: N/A Amount of rainfa	III (inches):N/A	
Summary of	Activities/Location	ons Inspected (i	nclude segment # and station	ing):	
					ting site work within segments 1 (checking
grade stakes	s) and 3 (bridge 13	30 work), and us	sing segment 6 for passage. E	T&L also loading out s	soil from Stowe Court laydown yard.
Inspection N					
Any Significa	int Discharges of Se	ediment (or othe	r) or Non-Compliance Actions?	☐ Yes	
Identify prese	ence of stockpiles a	nd document wh	nen placed and when removed (week maximum for stock	(piles) □ Yes ⋈ No
,					, — · · · · · — · · · ·
Compliance	with Previous Obse	rvations? 🗵 Ye	s □ No		
N 0 41	A . d D	and the same			
New Correct	ve Action Recomm	endations \square Y	es 🛛 No		
New Routine	Maintenance Reco	mmendations?	☐ Yes ⊠ No		
ENVIRONME	NTAL COMPLIAN	CE			
Compliant wi	th applicable permit	ts and applicable	e environmental requirements?	YES ⊠ NO □ If not	t, explain:
Other Comm	nents & Observation	ons			Many am
I conducted	a dewatering insp	ection & turbid	ity monitoring at Bridge 130 v	vithin segment 3.	
					Authorized Signature
					Date 11-20-23





EVERSOURCE PROJECT MANAGER

Name: Bill Cooper

Phone: 812-929-3481 (mobile)

Email: bill.cooper@eversource.com

EVERSOURCE ENVIRONMENTAL CONTACT

Name: Matt Devlin Phone: 508-596-0147

matthew.devlin@eversource.com Email:

EVERSOURCE CONSTRUCTION

SUPERVISOR

Matt Lagoy Name: Phone: 413-320-8752

matthew.Lagoy@eversource.com Email:

ENVIRONMENTAL CONSULTANT

Primary Contact (Epsilon Associates)

Name: Marc Bergeron (Epsilon

Associates)

Phone: 508-212-0420 (mobile)

Email: mbergeron@epsilonassociates.com

Secondary Contact (SWCA)

Name: Rebecca Weissman (SWCA)

Phone: 339-203-7045

Email: Rebecca.weissman@swca.com

PRIME CONTRACTOR (BOND)

Name: Matt Stock Phone: 617-512-6766

mstock@bond-civilutility.com Email:

SUB CONTRACTOR (ET & L Corp.)

Name: Ethan Wilkins Phone: 978-501-9826


Email: ewilkins@etlcorp.com

Environmental Monitoring Photographs

Epsilon ASSOCIATES INC.			PHOTOGRAPHIC LOG
Client Name: Eversource	Site Location: Sudbury Reliability Project	to Hudson Transmission	Town: Hudson
Photo No.: 1 Date: 11-20-2	3		
Description: Work area within segment 3 - segment 2, bridge 130 work a footing work. Looking westwa	rea,		

Client Name: Eversource Site Location: Sudbury to Hudson Transmission Reliability Project Photo No.: 2 Date: 11-20-23 Description: Work area within segment 2 -> segment 3, bridge 130 work area, looking eastward.

Client Name: Eversource Site Location: Sudbury to Hudson Transmission Reliability Project Photo No.: 3 Date: 11-20-23 Description: Bonazzoli laydown yard, looking westward.



Environmental Monitoring Photographs

Client Name: Eversource Site Location: Sudbury to Hudson Transmission Reliability Project Description: Work area within segment 3 -> segment 2, bridge 130 work area, newly laid footing on segment 3 side. Looking westward.

Epsilon

PHOTOGRAPHIC LOG

Client Name:	Eversource	Sit
Onchit Hanne	L V C I O C C I C C	010

Date: 11-20-23

Site Location: Sudbury to Hudson Transmission Reliability Project

Town: Hudson

Description:

Photo No.: 6

Segment 6, existing erosion control, use as vehicle access to Segment 7, looking eastward.



EpsilonASSOCIATES INC.

PHOTOGRAPHIC LOG

Client Name: Eversource Site Location: Sudbury to Hudson Transmission Reliability Project Town: Hudson

Description:

Photo No.: 7

Work area within segment 1, existing erosion controls, work on checking grading stakes, looking westward.

Date: 11-20-23



Epsilon

PHOTOGRAPHIC LOG

Client Name: Eversource Site Location: Sudbury to Hudson Transmission Reliability Project Town: Hudson

Photo No.: 8 Date: 11-20-23

Description:

Segment 6 -> 7, existing signage indicating restricted use remains in place. Segment 7 work area out of sight eastward. Looking eastward.







Weekly ☐ Storm Event ☐ Daily ☒ Date: 11/20/2023 Time: 7:00am-3:00pm	Project Name:
Inspector name(s), title(s) and qualifications: Ariel Leclerc (SWCA), Compliance Monitor, CESSWI,	Sudbury to Hudson
QCIS, QPSWPPP	Transmission Reliability Project
Others present/affiliation(s): Terry Ramborger (AECOM), Personnel from multiple companies also onsite	Project Location:
Precipitation/Weather (since last inspection): Clear, 30s-40s	Sudbury, Hudson, Stow, and Marlborough, MA
Weather conditions (time of inspection & future outlook): Sunny, 30s	USEPA #:
Inspection Location Description (include segment # and stationing): Segments 7-14 and Sudbury Substation	MAR1003UW
+Storm event info (approx): N/A Start date/time: N/A Duration:Amount of rainfall (inches): N/A	
Summary of Activities/Locations Inspected (include segment # and stationing): Eversouce working within Sudbury Substation; Final grading/gravel spreading in segment 7; Tree 11; Conduit/ductbank installation in segments 10, 11, 13, and 14.	removal for swale within segment
Inspection Notes:	
Any Significant Discharges of Sediment (or other) or Non-Compliance Actions? No	
Identify presence of stockpiles and document when placed and when removed (week maximum for stock No	piles)
Compliance with Previous Observations? Yes.	
New Corrective Action Recommendations	
New Routine Maintenance Recommendations □ □ □ □	
ENVIRONMENTAL COMPLIANCE	
Compliant with applicable permits and applicable environmental requirements? YES 🗵 NO 🗆 If not	, explain:
Other Comments & Observations	
-Dewatering inspection conducted in segment 14. See additional dewatering inspection report.	1 ~ 6 5 0 6.
-Damaged silt fence was noted in segment 11, but was repaired immediately.	Avail (- Le Mei
	Authorized Signature 11/20/2023
	Date





EVERSOURCE PROJECT MANAGER

Name: Bill Cooper Phone: 812-929-3481

Email: bcooper@entrustsol.com

EVERSOURCE ENVIRONMENTAL CONTACT

Name: Matt Devlin Phone: 508-596-0147

Email: matthew.devlin@eversource.com

EVERSOURCE CONSTRUCTION SUPERVISOR

Name: Matt Lagoy Phone: 413-320-8752

Email Matthew.Lagoy@eversource.com

ENVIRONMENTAL CONSULTANT

Primary Contact (Epsilon Associates)

Name: Marc Bergeron (Epsilon Associates)

Phone: 508-212-0420 (mobile)

Email: mbergeron@epsilonassociates.com

Secondary Contact (SWCA)

Name: Rebecca Weissman (SWCA)

Phone: 339-203-7045

Email: rebecca.weissman@swca.com

PRIME CONTRACTOR (BOND)

Primary Contact (BOND)
Name: Matt Stock

Phone: 617-512-6766

Email: mstock@bond-civilutility.com

SUB CONTRACTOR (ET&L Corp.)

Name: Ethan Wilkins
Phone: 978-501-9826
Email: ewilkins@etlcorp.com



Environmental Monitoring Photographs

PHOTOGRAPHIC LOG

Client Name: Eversource

Site Location: Sudbury to Hudson Transmission **Reliability Project**

Town: Sudbury

Photo No.: 1

Date: 11/20/2023

Description:

View of wetland replication area at eastern end of segment 14. Facing west.



PHOTOGRAPHIC LOG

Client Name: Eversource

Site Location: Sudbury to Hudson Transmission **Reliability Project**

Town: Sudbury

Photo No.: 2

11/20/2023

Date:

Description:

View of Bond's work area and dewatering operation in segment 14. See additional dewatering inspection report. Facing west.





Environmental Monitoring Photographs

Epsil	lon ATES INC.		ı	PHOTOGRAPHIC LOG
Client Name:	Eversource	Site Location: Sudbury Reliability Project	to Hudson Transmission	Town: Sudbury
Photo No.: 3	Date: 11/20/2023			
Description: View of Bond's segment 13. Fa				

Epsil	lon ates inc.		P	PHOTOGRAPHIC LOG
Client Name:	Eversource	Site Location: Sudbury Reliability Project	to Hudson Transmission	Town: Sudbury
Photo No.: 4	Date: 11/20/2023			
Description: View of ET&L coremoval for swa 11. Facing west	le within segment			



Environmental Monitoring Photographs

Client Name: Eversource Site Location: Sudbury to Hudson Transmission Reliability Project Photo No.: 5 Date: 11/20/2023 Description: View of Bond installing conduit and ductbank in segment 10. Facing west.

Client Name: Eversource Site Location: Sudbury to Hudson Transmission Reliability Project Photo No.: 6 Date: 11/20/2023 Description: View of ET&L working in segment 7. Facing east.



					B : (N
☐ Weekly	☐ Storm Event	☑ Other	Date: 11-21-23	Time: 7AM-3PM	Project Name:
Inspector nan	ne(s), title(s) and q	ualifications: Mary To	ner (AECOM), Biologist I,	EPA (CGP) Site	Sudbury to Hudson Transmission Reliability
•	nt/affiliation(s): Bon	d, ET&L, & SWCA pe	ersonnel.		Project
•	, ,	t inspection): Clear, 20			Project Location:
Weather cond	ditions (time of insp	pection & future outloo	k): Mixed, 30s		Sudbury, Hudson, Stow, and Marlborough, MA
			nd stationing): Segments 1 work areas around manh		USEPA #:
Avenue.	oo wan, otowe o	ourt & Bornazzon), &	work areas around mann	oles within i olest	MAR1003UW
*Storm event	info (approx): Start	t date/time: N/A Dura	tion: N/A Amount of rainfal	(inches):N/A	
Summary of	Activities/Location	ons Inspected (includ	de segment # and stationi	ng):	
					ite work within segments 1 (installing
),2 (bridge 130 wo	rk), 3 (bridge 130 wo	rk), and segment 5 (hydro	seeding). SWCA conductin	g invasive species checks in multiple
segments.					
Inspection N	lotes:				
Any Significan	nt Discharges of Se	ediment (or other) or N	Non-Compliance Actions?	□ Yes ⊠ No	
Identify prese	ence of stockpiles a	nd document when pl	aced and when removed (v	eek maximum for stockpiles) □ Yes ⊠ No
Compliance v	vith Previous Obse	nvations? ⊠ Ves	□ No		
Compliance v	viii i revious obse	TVations: 🖂 TCS	⊒ 140		
New Corrective	ve Action Recomm	endations □ Yes	⊠ No		
New Routine	Maintenance Reco	ommendations? □ Ye	es 🛛 No		
			2		
ENVIRONME	NTAL COMPLIAN	CE			
Compliant wit	h applicable permit	ts and applicable envi	ronmental requirements?	YES NO If not, exp	lain:
Other Comm	ents & Observation	ons			0
			onitoring at Bridge 130 w	thin soamont 3	- Maryane
i conducted	a dewatering map	ection & turbialty in	omitoring at bridge 130 w	unii seginent s.	Authorized Signature
					Date 11-21-23





EVERSOURCE PROJECT MANAGER

Name: Bill Cooper

Phone: 812-929-3481 (mobile)

Email: bill.cooper@eversource.com

EVERSOURCE ENVIRONMENTAL CONTACT

Name: Matt Devlin Phone: 508-596-0147

matthew.devlin@eversource.com Email:

EVERSOURCE CONSTRUCTION

SUPERVISOR

Matt Lagoy Name: Phone: 413-320-8752

matthew.Lagoy@eversource.com Email:

ENVIRONMENTAL CONSULTANT

Primary Contact (Epsilon Associates)

Name: Marc Bergeron (Epsilon

Associates)

Phone: 508-212-0420 (mobile)

Email: mbergeron@epsilonassociates.com

Secondary Contact (SWCA)

Name: Rebecca Weissman (SWCA)

Phone: 339-203-7045

Email: Rebecca.weissman@swca.com

PRIME CONTRACTOR (BOND)

Name: Matt Stock Phone: 617-512-6766

mstock@bond-civilutility.com Email:

SUB CONTRACTOR (ET & L Corp.)

Name: Ethan Wilkins Phone: 978-501-9826

Email: ewilkins@etlcorp.com

Environmental Monitoring Photographs

Client Name: Eversource Site Location: Sudbury to Hudson Transmission Reliability Project Photo No.: 1 Date: 11-21-23 Description: Work area within Segment 1. installation of French drains at Chestnut Street flyover. Looking westward.

Epsilon Client Name - Everyour

PHOTOGRAPHIC LOG

Client Name: Eversource

Site Location: Sudbury to Hudson Transmission Reliability Project

Town: Hudson

Photo No.: 2 Dat

Date: 11-21-23

Description:

Segment 1, location of newly installed French drains under Chestnut Street flyover. Looking westward.



Epsilon

PHOTOGRAPHIC LOG

Client Name: Eversource Site Location: Sudbury to Hudson Transmission Reliability Project Town: Hudson

Photo No.: 3 Date: 11-21-23

Description:

Work area within segment 2 -> segment 3, bridge 130 work area, with newly placed stakes, looking eastward.



Epsilon

PHOTOGRAPHIC LOG

Client Name: Eversource Site Location: Sudbury to Hudson Transmission Reliability Project Town: Hudson

Photo No.: 4 Date: 11-21-23

Description:

Work area within Segment 3 -> Segment 2, bridge 130, footing work and newly established protection for anticipated precipitation. Looking westward.



Environmental Monitoring Photographs

Epsil	on ATES INC.		F	PHOTOGRAPHIC LOG
Client Name:	Eversource	Site Location: Sudbury Reliability Project	to Hudson Transmission	Town: Hudson
Photo No.: 5	Date: 11-21-23			
Description: Work area with newly installed looking eastwa	hydroseeding,			

Client Name: Eversource Site Location: Sudbury to Hudson Transmission Reliability Project Description: Segment 6, existing erosion controls, invasive species check, looking eastward.

Epsilon ASSOCIATES INC.

PHOTOGRAPHIC LOG

Client Name: Eversource

Site Location: Sudbury to Hudson Transmission Reliability Project

Town: Hudson

Photo No.: 7

Date: 11-21-23

Description:

Bonazzoli laydown yard, looking westward.



Epsilon

PHOTOGRAPHIC LOG

Client Name: Eversource

Date: 11-21-23

Site Location: Sudbury to Hudson Transmission Reliability Project

Town: Hudson

Description:

Photo No.: 8

Stowe Court laydown yard, looking eastward.







Weekly ☐ Storm Event ☐ Daily ☒ Date: 11/21/2023 Time: 7:00am-3:00pm	Project Name:
Inspector name(s), title(s) and qualifications: Ariel Leclerc (SWCA), Compliance Monitor, CESSWI, QCIS, QPSWPPP	- Sudbury to Hudson Transmission Reliability Project
Others present/affiliation(s): Terry Ramborger (AECOM), Personnel from multiple companies also onsite	Project Location:
Precipitation/Weather (since last inspection): Clear, 30s-40s	Sudbury, Hudson, Stow, and Marlborough, MA
Weather conditions (time of inspection & future outlook): Sunny, 30s	USEPA #:
Inspection Location Description (include segment # and stationing): Segments 7-14 and Sudbury Substation	MAR1003UW
+Storm event info (approx): N/A Start date/time: N/A Duration:Amount of rainfall (inches): N/A	
Summary of Activities/Locations Inspected (include segment # and stationing): Eversouce working within Sudbury Substation; Tree removal for swale within segment 11; Condui 10, 11, 13, and 14.	t/ductbank installation in segments
Inspection Notes:	
Any Significant Discharges of Sediment (or other) or Non-Compliance Actions? No	
Identify presence of stockpiles and document when placed and when removed (week maximum for stock Stockpiles noted within ROW in segment 10.	zpiles)
Compliance with Previous Observations? Yes.	
New Corrective Action Recommendations □ □ □ □	
New Routine Maintenance Recommendations	
ENVIDONMENTAL COMPLIANCE	
ENVIRONMENTAL COMPLIANCE Compliant with applicable permits and applicable environmental requirements? YES ⋈ NO □ If no	t, explain:
Other Comments & Observations	
-Dewatering inspection conducted in segment 14. See additional dewatering inspection report.	Aval C. Le Mer
	Authorized Signature
	11/21/2023
	Date





EVERSOURCE PROJECT MANAGER

Name: Bill Cooper Phone: 812-929-3481

Email: bcooper@entrustsol.com

EVERSOURCE ENVIRONMENTAL CONTACT

Name: Matt Devlin Phone: 508-596-0147

Email: matthew.devlin@eversource.com

EVERSOURCE CONSTRUCTION SUPERVISOR

Name: Matt Lagoy Phone: 413-320-8752

Email Matthew.Lagoy@eversource.com

ENVIRONMENTAL CONSULTANT

Primary Contact (Epsilon Associates)

Name: Marc Bergeron (Epsilon Associates)

Phone: 508-212-0420 (mobile)

Email: mbergeron@epsilonassociates.com

Secondary Contact (SWCA)

Name: Rebecca Weissman (SWCA)

Phone: 339-203-7045

Email: rebecca.weissman@swca.com

PRIME CONTRACTOR (BOND)

Primary Contact (BOND)
Name: Matt Stock

Phone: 617-512-6766

Email: mstock@bond-civilutility.com

SUB CONTRACTOR (ET&L Corp.)

Name: Ethan Wilkins
Phone: 978-501-9826
Email: ewilkins@etlcorp.com



Environmental Monitoring Photographs

Client Name: Eversource Site Location: Sudbury to Hudson Transmission Reliability Project Photo No.: 1 Date: 11/21/2023 Description: View of Bond's work area and dewatering operation in segment 14. See additional dewatering inspection report. Facing west.

Client Name: Eversource Site Location: Sudbury to Hudson Transmission Reliability Project Photo No.: 2 Date: 11/21/2023 Description: View of Bond's work area in segment 13. Facing east.



Environmental Monitoring Photographs

Client Name: Eversource Site Location: Sudbury to Hudson Transmission Reliability Project Photo No.: 3 Date: 11/21/2023 Description: View of ET&L conducting tree removal for swale within segment 11. Facing west.


Client Name: Eversource Site Location: Sudbury to Hudson Transmission Reliability Project Photo No.: 4 Date: 11/21/2023 Description: View of stockpiles noted in segment 10. Facing west.



Environmental Monitoring Photographs

Client Name: Eversource Site Location: Sudbury to Hudson Transmission Reliability Project Photo No.: 5 Date: 11/21/2023 Description: View of area above collapsed culvert in segment 9. Facing west.

Client Name: Eversource Site Location: Sudbury to Hudson Transmission Reliability Project Photo No.: 6 Date: 11/21/2023 Description: View of Bridge 128. No work observed today. Facing west.





Storm Event
Summary of Activities/Locations Inspected (include segment # and stationing): Activity noted within two of three laydown yards (Main Street & Bonazzoli), all in Hudson. ET&L conducting site work Segments 2 and 3 (bridge 130, either side of river).
Inspection Notes:
Any Significant Discharges of Sediment (or other) or Non-Compliance Actions? Yes No
ldentify presence of stockpiles and document when placed and when removed (week maximum for stockpiles) ☐ Yes ☐ No
Compliance with Previous Observations? ⊠ Yes □ No
New Corrective Action Recommendations ☐ Yes
New Routine Maintenance Recommendations? ☐ Yes ⊠ No
ENVIRONMENTAL COMPLIANCE
Compliant with applicable permits and applicable environmental requirements? YES 🖾 NO 🗌 If not, explain:
Other Comments & Observations Manyama
This SWPPP inspection covers Segments 1-6; all laydown yards in Hudson & manhole/road work
areas (Forest Ave). Balance of SWPPP inspection-Segments 7-14 & Sudbury Substation carried out by Ariel Leclerc. Date 11-22-23
I conducted a dewatering inspection and turbidity sampling within segment 3, associated with Bridge 130 work.





EVERSOURCE PROJECT MANAGER

Name: Bill Cooper

Phone: 812-929-3481 (mobile)

Email: bill.cooper@eversource.com

EVERSOURCE ENVIRONMENTAL CONTACT

Name: Matt Devlin Phone: 508-596-0147

matthew.devlin@eversource.com Email:

EVERSOURCE CONSTRUCTION

SUPERVISOR

Matt Lagoy Name: Phone: 413-320-8752

matthew.Lagoy@eversource.com Email:

ENVIRONMENTAL CONSULTANT

Primary Contact (Epsilon Associates)

Name: Marc Bergeron (Epsilon

Associates)

Phone: 508-212-0420 (mobile)

Email: mbergeron@epsilonassociates.com

Secondary Contact (SWCA)

Name: Rebecca Weissman (SWCA)

Phone: 339-203-7045

Email: Rebecca.weissman@swca.com

PRIME CONTRACTOR (BOND)

Name: Matt Stock Phone: 617-512-6766

mstock@bond-civilutility.com Email:

SUB CONTRACTOR (ET & L Corp.)

Name: Ethan Wilkins Phone: 978-501-9826

Email: ewilkins@etlcorp.com

	neral Information
(If necessary, complete additional inspection	reports for each separate inspection location.)
Inspector	Information
Inspector Name: Mary Toner EPA (CGP) Site Inspector	Title: Biologist I
Company Name: AECOM	Email: mary.toner@aecom.com
Address: 12 Hewins Street, Falmouth, MA 02540	Phone Number: 774-255-0331
Inspection	on Details
Inspection Date: 11-22-23	Inspection Location: This SWPPP inspection covers Segments 1-6; all laydown yards in Hudson & manhole/road work areas (Forest Ave). Balance of SWPPP inspection-Segments 7-14 & Sudbury Substation carried out by Ariel Leclerc.
Inspection Start Time: 7:00AM	Inspection End Time: 3:00PM
Current Phase of Construction: ROW work; substation work	Weather Conditions During Inspection: Sunny, 30-40s
Did you determine that any portion of your site was unsafe for inspection per CGP	Part 4.5? ☐ Yes ⊠ No
If "Yes," provide the following information:	
Location of unsafe conditions:	
The conditions that prevented you inspecting this location:	
Indicate the required inspection frequency: (Check all that apply. You may be su	bject to different inspection frequencies in different areas of the site.)
Standard Frequency (CGP Part 4.2): ☐ At least once every 7 calendar days; OR ☐ Once every 14 calendar days and within 24 hours of the occurrence of either	er:
 A storm event that produces 0.25 inches or more of rain within a 24-hou A snowmelt discharge from a storm event that produces 3.25 inches or 	
Increased Frequency (CGP Part 4.3.1) (If site discharges to sediment or nutrient-im ☑ Once every 7 calendar days and within 24 hours of the occurrence of either	
 A storm event that produces 0.25 inches or more of rain within a 24-hou A snowmelt discharge from a storm event that produces 3.25 inches or 	

Reduced Frequency (CGP Part 4.4):
□ For stabilized areas: Twice during first month, no more than 14 calendar days apart; then once per month after first month until permit coverage is terminated
Eor stabilized areas on "linear construction sites": Twice during first month, no more than 14 calendar days apart; then once more within 24 hours of the
occurrence of either:
 A storm event that produces 0.25 inches or more of rain within a 24-hour period, or
 A snowmelt discharge from a storm event that produces 3.25 inches or more of snow within a 24-hour period
□ For arid, semi-arid, or drought-stricken areas during seasonally dry periods or during drought: Once per month and within 24 hours of the occurrence of
either:
A storm event that produces 0.25 inches or more of rain within a 24-hour period, or
 A snowmelt discharge from a storm event that produces 3.25 inches or more of snow within a 24-hour period
☐ For frozen conditions where construction activities are being conducted: Once per month
Was this inspection triaggred by a storm event producing 0.25 inches or more of rain within a 24 hour period2. \boxtimes Voc. \square No.
Was this inspection triggered by a storm event producing 0.25 inches or more of rain within a 24-hour period? ⊠ Yes □ No
If "Yes," how did you determine whether the storm produced 0.25 inches or more of rain?
If "Yes," how did you determine whether the storm produced 0.25 inches or more of rain? Solution of the control of the contro
If "Yes," how did you determine whether the storm produced 0.25 inches or more of rain? ☑ On-site rain gauge: 0.75" ☑ Weather station representative of site.
If "Yes," how did you determine whether the storm produced 0.25 inches or more of rain? Solution of the control of the contro
If "Yes," how did you determine whether the storm produced 0.25 inches or more of rain? ☐ On-site rain gauge: 0.75" ☐ Weather station representative of site. ☐ Weather station location: NOAA, Laurence G Hanscomb Field Airport 1.01"
If "Yes," how did you determine whether the storm produced 0.25 inches or more of rain? On-site rain gauge: 0.75" Weather station representative of site. Weather station location: NOAA, Laurence G Hanscomb Field Airport 1.01" Total rainfall amount that triggered the inspection (inches): N/A
If "Yes," how did you determine whether the storm produced 0.25 inches or more of rain? On-site rain gauge: 0.75" Weather station representative of site. Weather station location: NOAA, Laurence G Hanscomb Field Airport 1.01" Total rainfall amount that triggered the inspection (inches): N/A Was this inspection triggered by a snowmelt discharge from a storm event producing 3.25 inches or more of snow within a 24-hour period?
If "Yes," how did you determine whether the storm produced 0.25 inches or more of rain? On-site rain gauge: 0.75" Weather station representative of site. Weather station location: NOAA, Laurence G Hanscomb Field Airport 1.01" Total rainfall amount that triggered the inspection (inches): N/A Was this inspection triggered by a snowmelt discharge from a storm event producing 3.25 inches or more of snow within a 24-hour period?
If "Yes," how did you determine whether the storm produced 0.25 inches or more of rain? ☑ On-site rain gauge: 0.75" ☑ Weather station representative of site. Weather station location: NOAA, Laurence G Hanscomb Field Airport 1.01" Total rainfall amount that triggered the inspection (inches): N/A Was this inspection triggered by a snowmelt discharge from a storm event producing 3.25 inches or more of snow within a 24-hour period? □ Yes ☑ No If "Yes," how did you determine whether the storm produced 3.25 inches or more of snow? □ On-site rain gauge
If "Yes," how did you determine whether the storm produced 0.25 inches or more of rain? ☑ On-site rain gauge: 0.75" ☑ Weather station representative of site. Weather station location: NOAA, Laurence G Hanscomb Field Airport 1.01" Total rainfall amount that triggered the inspection (inches): N/A Was this inspection triggered by a snowmelt discharge from a storm event producing 3.25 inches or more of snow within a 24-hour period? □ Yes ☒ No If "Yes," how did you determine whether the storm produced 3.25 inches or more of snow? □ On-site rain gauge □ Weather station representative of site.
If "Yes," how did you determine whether the storm produced 0.25 inches or more of rain? ☑ On-site rain gauge: 0.75" ☑ Weather station representative of site. Weather station location: NOAA, Laurence G Hanscomb Field Airport 1.01" Total rainfall amount that triggered the inspection (inches): N/A Was this inspection triggered by a snowmelt discharge from a storm event producing 3.25 inches or more of snow within a 24-hour period? □ Yes ☑ No If "Yes," how did you determine whether the storm produced 3.25 inches or more of snow? □ On-site rain gauge

Section B – Condition and Effectiveness of Erosion and Sediment (E&S) Controls (CGP Part 2.2) (Insert additional rows if needed)					
Type and Location of E&S Control	Conditions Requiring Routine Maintenance? ¹	If "Yes," How Many Times (Including This Occurrence) Has This Condition Been Identified?	Conditions Requiring Corrective Action? ^{2, 3}	Date on Which Condition First Observed (If Applicable)?	Description of Conditions Observed
Silt fencing at entrance pads throughout.	☐ Yes ☒ No	N/A	☐ Yes ☒ No	N/A	Silt fencing installed per the plan & operating properly segments 1-6.
2. Silt Fencing on ROW in Hudson	☐ Yes ☒ No	N/A	☐ Yes ☒ No	N/A	Silt fencing is installed and operating properly in segments 1 - 6.
3. Silt Fencing on ROW in Sudbury	☐ Yes ☒ No	N/A	☐ Yes ☒ No	N/A	N/A – Sudbury segment inspections conducted by Ariel Leclerc.
4. Construction entrance pads	☐ Yes ☒ No	1	☐ Yes ☒ No	N/A	Construction entrance pads are installed per the plan & operating properly in segments 1-6.
5. Compost filter tubes in Hudson & Sudbury	☐ Yes ☒ No	N/A	☐ Yes ☒ No	N/A	Compost filter tubes pads are installed per the plan & operating properly in segments 1-6. New black tubes installed within segment 1.
6. Inlet protection	☐ Yes ☒ No	N/A	☐ Yes ⊠ No	N/A	Silt sack inlet protection installed throughout project operating properly. All silt sack inlet protection has been removed for the season.
7. Straw wattles in Hudson at main street laydown yard.	☐ Yes ⊠ No	N/A	☐ Yes ⊠ No	N/A	Straw wattles are operating properly. However, it is recommended that straw wattles with plastic netting be replaced with biodegradable compost filter tubes (per Eversource requirement).
8. Filter tubes at MH#1 area at Hudson Power & Light	☐ Yes ☒ No	N/A	☐ Yes ☒ No	N/A	Filter tubes installed correctly & operating properly.
9. Silt fencing at laydown yards (25 Stowe Ct & 17 Bonazzoli Avenue)	☐ Yes ☒ No	N/A	☐ Yes ⊠ No	N/A	Silt fencing installed correctly & operating properly.
10. Turbidity curtain/floating silt fencing in Hudson.	☐ Yes ☒ No	N/A	☐ Yes ⊠ No	N/A	Floating silt fencing installed & operating properly within segments 2/3 at Bridge 130.
11. Silt fencing & filter tubes along Forest Avenue.	☐ Yes ☒ No	N/A	☐ Yes ⊠ No	N/A	Silt fence & filter tubes have been removed now that road work is complete for the season.
12. Silt fencing & filter tubes along Wilkins Avenue.	☐ Yes ☒ No	N/A	☐ Yes ☒ No	N/A	Silt fence & filter tubes have been removed now that road work is complete for the season.

13. Rock lined swale & rock check dams in segment1.	□ Yes ⊠ No	N/A	□ Yes ⊠ No	N/A	Rock lined swale & check dams installed & operating properly within segment 1 (Hudson & Stow).
14. Rock lined swale & rock check dams in segment 5.					Rock lined swale & check dams installed & operating properly within segment 5.
	nts and record the req	-			e location (including this occurrence), follow the ewhy you believe the specific condition should

²Corrective actions are triggered only for specific conditions (CGP Part 5.1):

- 1. A stormwater control needs a significant repair or a new or replacement control is needed, or, in accordance with Part 2.1.4.c, you find it necessary to repeatedly (i.e., three (3) or more times) conduct the same routine maintenance fix to the same control at the same location (unless you document in your inspection report under Part 4.7.1.c that the specific reoccurrence of this same problem should still be addressed as a routine maintenance fix under 2.1.4); or
- 2. A stormwater control necessary to comply with the requirements of this permit was never installed, or was installed incorrectly; or
- 3. Your discharges are not meeting applicable water quality standards; or
- 4. A prohibited discharge has occurred (see CGP Part 1.3); or
- 5. During the discharge from site dewatering activities:
 - a. The weekly average of your turbidity monitoring results exceeds the 50 NTU benchmark (or alternate benchmark if approved by EPA pursuant to Part 3.3.2.b); or
 - b. You observe or you are informed by EPA, State, or local authorities of the presence of the conditions specified in Part 4.6.3.e.

³ If a condition on your site requires a corrective action, you must also fill out a corrective action log found at https://www.epa.gov/npdes/construction-general-permit-resources-tools-and-templates. See CGP Part 5.4 for more information.

Section C – Condition and Effectiveness of Pollution Prevention (P2) Practices and Controls (CGP Part 2.3) (Insert additional rows if needed)						
Type and Location of P2 Practices and Controls	Conditions Requiring Routine Maintenance? ¹	If "Yes," How Many Times (Including This Occurrence) Has This Condition Been Identified?	Conditions Requiring Corrective Action? ^{2, 3}	Date on Which Condition First Observed (If Applicable)?	Description of Conditions Observed	
Sanitary waste facilities, project wide	☐ Yes ☒ No	N/A	☐ Yes ⊠ No	N/A	No issues noted.	
Sediment tracking/street sweeping	☐ Yes ☒ No	N/A	☐ Yes ⊠ No	N/A	No issues noted.	

¹ Routine maintenance includes minor repairs or other upkeep performed to ensure that the site's stormwater controls remain in effective operating condition, not including significant repairs or the need to install a new or replacement control. Routine maintenance is also required for specific conditions: (1) for perimeter controls, whenever sediment has accumulated to half or more the above-ground height of the control (CGP Part 2.2.3.c.i); (2) where sediment has been tracked-out from the site onto paved roads, sidewalks, or other paved areas (CGP Part 2.2.4.d); (3) for inlet protection measures, when sediment accumulates, the filter becomes clogged, and/or performance is compromised (CGP Part 2.2.10.b); and (4) for sediment basins, as necessary to maintain at least half of the design capacity of the basin (CGP Part 2.2.12.f)

Storage handling of materials	☐ Yes ☒ No	N/A	☐ Yes ⊠ No	N/A	No issues noted.
4. Fuel tank (600 gallons) at 555 Main Street laydown yard.	☐ Yes ☒ No	N/A	☐ Yes ⊠ No	N/A	No issues noted.
5. Concrete washout pit within segment 1	□ Yes ⊠ No	N/A	☐ Yes ⊠ No	N/A	Designated concrete washout pit installed in segment 1 for work at walls 1 & 2. Work complete and within washout area concrete is dry.

If the same routine maintenance was found to be necessary three or more times for the same control at the same location (including this occurrence), follow the corrective action requirements and record the required information in your corrective action log, or describe here why you believe the specific condition should still be addressed as routine maintenance:

Section D – Stabilization of Exposed Soil (CGP Part 2.2.14) (Insert additional rows if needed)					
Specific Location That Has Been or Will Be Stabilized	Stabilization Method and Applicable Deadline	Stabilization Initiated?	Final Stabilization Criteria Met?	Final Stabilization Photos Taken?	Notes
Areas where invasive species removal has been completed to date near bridge 128 within segment 7.	Seed & straw Stabilization deadline is 7 days.	Yes □ No If "Yes," date initiated: 8/4/2023	☐ Yes ☒ No If "Yes," date criteria met:	☐ Yes ☒ No	Seed & straw have been applied to areas where invasive plants have been removed near bridge 128 within segment 7. Two rounds, as noted.
		10/20/2023			Segment 7 inspection this week conducted by Ariel Leclerc.
2. Road shoulder at 156 Forest Avenue near MH #4	Seed & straw Stabilization deadline is 7 days.	✓ Yes □ No If "Yes," date initiated: 10/30/2023	☐ Yes ☒ No If "Yes," date criteria met:	☐ Yes ☒ No	Loam, seed & straw were applied to disturbed road shoulder.
3. Hydroseeding within segments 2, 3, & 4	Hydroseeding Stabilization deadline is 7 days.	✓ Yes □ No If "Yes," date initiated: 11/14/2023	☐ Yes ☒ No If "Yes," date criteria met:	☐ Yes ⊠ No	Hydroseeding completed within segment 2 (Chestnut Street to water supply road [Sta# 142+00]; segment 3 (Perkins access road [Sta# 165+50] to Main Street & segment 4 (Main Street to Parmenter Road).

4. Hydroseeding within	Hydroseeding		☐ Yes ⊠ No	☐ Yes ☒ No	Hyroseeding conducted between Sta#
segment 5	Stabilization deadline is 7 days.	If "Yes," date initiated:	If "Yes," date criteria met:		319+25 and Sta# 329+00 on north side, Parmenter Road and Sta #324+00 on south side. Raking to White Pond Road.

Section E – Description of Discharges (CGP Part 4.6.2) (Insert additional rows if needed)							
Was a discharge (not includin	Was a discharge (not including dewatering) occurring from any part of your site at the time of the inspection?⁴ ☐ Yes ☒ No						
 The visual quality of the characteristics of pollutants. 	f the discharge, including color; odor; floating, settled, or suspended solids; foam; oil sheen; and other indicators of stormwater ollutant characteristics that are visible from your site and attributable to your discharge in receiving waters or in other constructed or						
Discharge Location	Observations						
1.							
2.							
3.							
4.							
5.							

⁴ If a dewatering discharge was occurring, you must conduct a dewatering inspection pursuant to CGP Part 4.3.2 and complete a separate dewatering inspection report.

Section F – Signature and Certification (CGP Part 4.7.2)

"I certify under penalty of law that this document and all attachments were prepared under my direction or supervision in accordance with a system designed to assure that qualified personnel properly gathered and evaluated the information contained therein. Based on my inquiry of the person or persons who manage the system, or those persons directly responsible for gathering the information, the information contained is, to the best of my knowledge and belief, true, accurate, and complete. I have no personal knowledge that the information submitted is other than true, accurate, and complete. I am aware that there are significant penalties for submitting false information, including the possibility of fine and imprisonment for knowing violations."

MANDATORY: Signature of Operator or "Duly Authorized Representative:"				
Signature: Matthew Devlin	Date: 11-22-23			
Printed Name: Matt Devlin	Affiliation: Senior Environmental Specialist - Licensing & Permitting - Eversource			
OPTIONAL: Signature of Contractor or Subcontractor Senior Environmental Scientist/Compliance Monitor				
Signature: Many fine	Date: 11-22-23			
Printed Name: Mary Toner EPA (CGP) Site Inspector	Affiliation: Biologist I			

Client Name: Eversource Site Location: Sudbury to Hudson Transmission Reliability Project Town: Hudson Town: Hudson Town: Hudson Description: Work area from segment 3 -> segment 2 (bridge 130 area), looking westward. Work area covered to protect from elements. Looking westward.

Epsilon ASSOCIATES INC.

PHOTOGRAPHIC LOG

Client Name: Eversource	Site Location: Sudbury to Hudson Transmission	Town: Hudson
	Reliability Project	

Description:

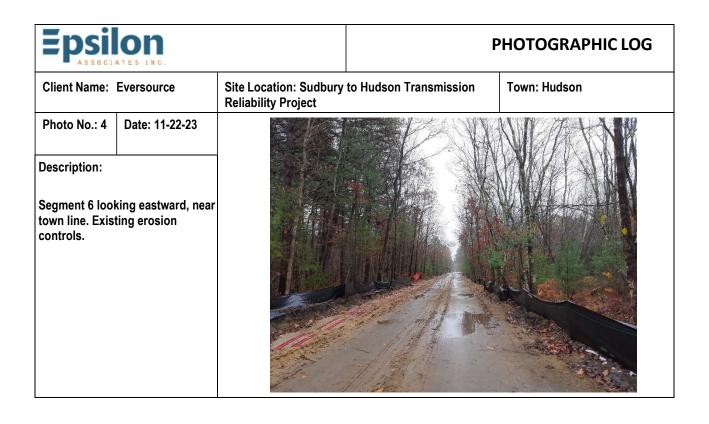
Photo No.: 2

Work area from segment 2 -> segment 3 (bridge 130 area), looking westward. Work area in Segment 3 covered to protect from elements. Looking eastward.

Date: 11-22-23



Client Name: Eversource Site Location: Sudbury to Hudson Transmission Reliability Project Photo No.: 3 Date: 11-22-23 Description: Segment 5, recently laid hydroseed atop stone & loam of swale, looking westward.



Client Name: Eversource Site Location: Sudbury to Hudson Transmission Reliability Project Photo No.: 5 Date: 11-22-23 Description: Yesterday's work area within segment 1, location of installation of French drains under Chestnut Street flyover, looking eastward.

Client Name: Eversource Site Location: Sudbury to Hudson Transmission Reliability Project Photo No.: 6 Date: 11-22-23 Description: Bonazzoli laydown yard, material loadout, looking southwestward.

Epsilon

PHOTOGRAPHIC LOG

Client Name: Eversource

Site Location: Sudbury to Hudson Transmission Reliability Project

Town: Hudson

Photo No.: 7

Date: 11-22-23

Description:

Stowe Court laydown yard, looking eastward.



Epsilon

PHOTOGRAPHIC LOG

Client Name: Eversource

Site Location: Sudbury to Hudson Transmission Reliability Project

Town: Hudson

Photo No.: 8 Date: 11-22-23

Description:

Work area within segment 3, near bridge 130. Fusing tubing in preparation for dewatering from Segment 2 side of bridge 130 to Segment 3 side.



CONSTRUCTION MONITORING REPORT Sudbury to Hudson Transmission Project



☑ Weekly ☑ Storm Event ☐ Other Date: 11-22-2023 Time: 7:00am-3:00pm	Project Name:			
Inspector name(s), title(s) and qualifications: Ariel Leclerc (SWCA), Compliance Monitor, CESSWI, QCIS, QPSWPPP	Sudbury to Hudson Transmission Reliability			
Others present/affiliation(s): Personnel from multiple companies also onsite	Project			
Precipitation/Weather (since last inspection): Rain, 30s-40s	Project Location:			
Weather conditions (time of inspection & future outlook): Rain, 40s	Sudbury, Hudson, Stow, and Marlborough, MA			
Inspection Location Description (include segment # and stationing): Segments 7-14 and Sudbury Substation	USEPA #:			
*Storm event info (approx): Start date/time: 11/21@11pmDuration:19 hrsAmount of rainfall (inches):0.75	MAR1003UW			
Summary of Activities/Locations Inspected (include segment # and stationing):				
Eversource working within Sudbury Substation; Final grading and gravel installation in segments 11 segments 10, 11, 13, and 14.	; Conduit/ductbank installation in			
Inspection Notes:				
Any Significant Discharges of Sediment (or other) or Non-Compliance Actions? ☐ Yes ⊠ No				
Identify presence of stockpiles and document when placed and when removed (week maximum for stockpiles) Stockpiles previously noted within ROW in segment 10 have been removed/spread.	□ Yes ⊠ No			
Compliance with Previous Observations? ⊠ Yes □ No				
New Corrective Action Recommendations? $\ \square$ Yes $\ \boxtimes$ No				
New Routine Maintenance Recommendations? ☐ Yes				
ENVIRONMENTAL COMPLIANCE				
Compliant with applicable permits and applicable environmental requirements? $\ oxin{tension}{ }$ Yes $\ oxin{tension}$ No $\ \ $ If not, explain	:			
Other Comments & Observations				
-This SWPPP inspection covers Segments 7-14 and Sudbury Substation. Balance of SWPPP inspection- Segments 1-6, MH #1-MH#4 areas (Forest Ave), and all laydown yards (Hudson) carried out by Mary Toner (AECOM).	Avril C. Le ale			
	Authorized Signature			
	Date			
	11/22/2023			





EVERSOURCE PROJECT MANAGER

Name: Mike Hager

Phone: 508-341-5815 (mobile)

Email: <u>Michael.hager@eversource.com</u>

EVERSOURCE ENVIRONMENTAL CONTACT

Name: Matt Devlin Phone: 508-596-0147

Email: <u>matthew.devlin@eversource.com</u>

EVERSOURCE CONSTRUCTION

SUPERVISOR

Name: Matt Lagoy Phone: 413-320-8752

Email: matthew.Lagoy@eversource.com

ENVIRONMENTAL CONSULTANT

Primary Contact (Epsilon Associates)

Name: Marc Bergeron (Epsilon

Associates)

Phone: 508-212-0420 (mobile)

Email: mbergeron@epsilonassociates.com

Secondary Contact (SWCA)

Name: Rebecca Weissman (SWCA)

Phone: 339-203-7045

Email: Rebecca.weissman@swca.com

PRIME CONTRACTOR (BOND)

Name: Matt Stock Phone: 617-512-6766

Email: <u>mstock@bond-civilutility.com</u>

SUB CONTRACTOR (ET & L Corp.)

Name: Ethan Wilkins
Phone: 978-501-9826
Email: ewilkins@etlcorp.com

Section A – General Information (If necessary, complete additional inspection reports for each separate inspection location.)				
Inspector	Information			
Inspector Name: Ariel Leclerc, CESSWI, QCIS, QPSWPPP	Title: Compliance Monitor			
Company Name: SWCA Environmental Consultants Email: ariel.leclerc@swca.com				
Address: 153 Cordaville Road, Suite 130, Southborough, MA 01772	Phone Number: 401-496-8471			
Inspection	on Details			
Inspection Date: 11/22/2023 Inspection Date: 11/22/2023 Inspection Date: 11/22/2023 Inspection Location: This SWPPP inspection covers Segments 7-14 and Sudbounder Substation. Balance of SWPPP inspection- Segments 1-6, MH #1-MH#4 areas (Forest Ave), and all laydown yards (Hudson) carried out by Mary Toner (AECOM).				
Inspection Start Time: 7:00am	Inspection End Time: 3:00pm			
Current Phase of Construction: Substation work and ROW work Weather Conditions During Inspection: Rain, 40s				
Did you determine that any portion of your site was unsafe for inspection per CGP Part 4.5? ☐ Yes ☒ No				
If "Yes," provide the following information:				
Location of unsafe conditions:				
The conditions that prevented you inspecting this location:				
Indicate the required inspection frequency: (Check all that apply. You may be subject to different inspection frequencies in different areas of the site.)				
Standard Frequency (CGP Part 4.2): At least once every 7 calendar days; OR Once every 14 calendar days and within 24 hours of the occurrence of either:				
 A storm event that produces 0.25 inches or more of rain within a 24-hour period, or A snowmelt discharge from a storm event that produces 3.25 inches or more of snow within a 24-hour period 				
Increased Frequency (CGP Part 4.3.1) (If site discharges to sediment or nutrient-impaired waters or to waters designated as Tier 2, Tier 2.5, or Tier 3): Solution Once every 7 calendar days and within 24 hours of the occurrence of either:				
 A storm event that produces 0.25 inches or more of rain within a 24-hour period, or A snowmelt discharge from a storm event that produces 3.25 inches or more of snow within a 24-hour period 				

Reduced Frequency (CGP Part 4.4):
For stabilized areas: Twice during first month, no more than 14 calendar days apart; then once per month after first month until permit coverage is terminated
For stabilized areas on "linear construction sites": Twice during first month, no more than 14 calendar days apart; then once more within 24 hours of the
occurrence of either:
 A storm event that produces 0.25 inches or more of rain within a 24-hour period, or
 A snowmelt discharge from a storm event that produces 3.25 inches or more of snow within a 24-hour period
For arid, semi-arid, or drought-stricken areas during seasonally dry periods or during drought: Once per month and within 24 hours of the occurrence of
either:
A storm event that produces 0.25 inches or more of rain within a 24-hour period, or
 A snowmelt discharge from a storm event that produces 3.25 inches or more of snow within a 24-hour period
☐ For frozen conditions where construction activities are being conducted: Once per month
Was this inspection triggered by a storm event producing 0.25 inches or more of rain within a 24-hour period? 🗵 Yes 🗆 No
If "Yes," how did you determine whether the storm produced 0.25 inches or more of rain?
If "Yes," how did you determine whether the storm produced 0.25 inches or more of rain? Solution of the control of the contro
If "Yes," how did you determine whether the storm produced 0.25 inches or more of rain? ☑ On-site rain gauge: 0.75" ☑ Weather station representative of site.
If "Yes," how did you determine whether the storm produced 0.25 inches or more of rain? Solution of the control of the contro
If "Yes," how did you determine whether the storm produced 0.25 inches or more of rain? On-site rain gauge: 0.75" Weather station representative of site. Weather station location: NOAA, Laurence G Hanscomb Field Airport: 1.01"
If "Yes," how did you determine whether the storm produced 0.25 inches or more of rain? ☑ On-site rain gauge: 0.75" ☑ Weather station representative of site.
If "Yes," how did you determine whether the storm produced 0.25 inches or more of rain? On-site rain gauge: 0.75" Weather station representative of site. Weather station location: NOAA, Laurence G Hanscomb Field Airport: 1.01" Total rainfall amount that triggered the inspection (inches): 0.75" from on-site rain gauge
If "Yes," how did you determine whether the storm produced 0.25 inches or more of rain? ☑ On-site rain gauge: 0.75" ☑ Weather station representative of site. Weather station location: NOAA, Laurence G Hanscomb Field Airport: 1.01" Total rainfall amount that triggered the inspection (inches): 0.75" from on-site rain gauge Was this inspection triggered by a snowmelt discharge from a storm event producing 3.25 inches or more of snow within a 24-hour period? □ Yes ☑ No If "Yes," how did you determine whether the storm produced 3.25 inches or more of snow? □ On-site rain gauge
If "Yes," how did you determine whether the storm produced 0.25 inches or more of rain? ☑ On-site rain gauge: 0.75" ☑ Weather station representative of site. Weather station location: NOAA, Laurence G Hanscomb Field Airport: 1.01" Total rainfall amount that triggered the inspection (inches): 0.75" from on-site rain gauge Was this inspection triggered by a snowmelt discharge from a storm event producing 3.25 inches or more of snow within a 24-hour period? □ Yes ⋈ No If "Yes," how did you determine whether the storm produced 3.25 inches or more of snow? □ On-site rain gauge □ Weather station representative of site.
If "Yes," how did you determine whether the storm produced 0.25 inches or more of rain? ☑ On-site rain gauge: 0.75" ☑ Weather station representative of site. Weather station location: NOAA, Laurence G Hanscomb Field Airport: 1.01" Total rainfall amount that triggered the inspection (inches): 0.75" from on-site rain gauge Was this inspection triggered by a snowmelt discharge from a storm event producing 3.25 inches or more of snow within a 24-hour period? □ Yes ☑ No If "Yes," how did you determine whether the storm produced 3.25 inches or more of snow? □ On-site rain gauge

Section B – Condition and Effectiveness of Erosion and Sediment (E&S) Controls (CGP Part 2.2) (Insert additional rows if needed)					
Type and Location of E&S Control	Conditions Requiring Routine Maintenance? ¹	If "Yes," How Many Times (Including This Occurrence) Has This Condition Been Identified?	Conditions Requiring Corrective Action? ^{2, 3}	Date on Which Condition First Observed (If Applicable)?	Description of Conditions Observed
Silt Fencing at Entrance pads throughout	☐ Yes ⊠ No	N/A	☐ Yes ☒ No	N/A	Silt fence is installed per the plan and operating properly at construction entrances at segments 8-14.
2. Construction Entrance Pads	☐ Yes ⊠ No	N/A	☐ Yes ⋈ No	N/A	Construction entrance pads are operating properly in segments 8-14.
3. Filter Tubes at Sudbury Substation	☐ Yes ⊠ No	N/A	☐ Yes ☒ No	N/A	Filter tubes are operating properly.
4. Silt Fencing on ROW in Sudbury	☐ Yes ⊠ No	N/A	☐ Yes ☒ No	N/A	Silt fence is installed in segments 7-14 and operating properly.
5. Filter Tubes on ROW in Sudbury	☐ Yes ☒ No	N/A	☐ Yes ☒ No	N/A	Filter tubes are installed and operating properly in segments 7, 9, 11, 12, 13, and 14.
6. Turbidity curtain/floating silt fencing in Sudbury	☐ Yes ☒ No	N/A	☐ Yes ☒ No	N/A	Turbidiy curtain/floating silt fence is installed at bridge 127. Supplemental silt fence has been installed at top of bank per request from Sudbury CC agent.

If the same routine maintenance was found to be necessary three or more times for the same control at the same location (including this occurrence), follow the corrective action requirements and record the required information in your corrective action log, or describe here why you believe the specific condition should still be addressed as routine maintenance:

²Corrective actions are triggered only for specific conditions (CGP Part 5.1):

- 1. A stormwater control needs a significant repair or a new or replacement control is needed, or, in accordance with Part 2.1.4.c, you find it necessary to repeatedly (i.e., three (3) or more times) conduct the same routine maintenance fix to the same control at the same location (unless you document in your inspection report under Part 4.7.1.c that the specific reoccurrence of this same problem should still be addressed as a routine maintenance fix under 2.1.4); or
- 2. A stormwater control necessary to comply with the requirements of this permit was never installed, or was installed incorrectly; or
- 3. Your discharges are not meeting applicable water quality standards; or
- 4. A prohibited discharge has occurred (see CGP Part 1.3); or
- 5. During the discharge from site dewatering activities:
 - a. The weekly average of your turbidity monitoring results exceeds the 50 NTU benchmark (or alternate benchmark if approved by EPA pursuant to Part 3.3.2.b); or
 - b. You observe or you are informed by EPA, State, or local authorities of the presence of the conditions specified in Part 4.6.3.e.

¹ Routine maintenance includes minor repairs or other upkeep performed to ensure that the site's stormwater controls remain in effective operating condition, not including significant repairs or the need to install a new or replacement control. Routine maintenance is also required for specific conditions: (1) for perimeter controls, whenever sediment has accumulated to half or more the above-ground height of the control (CGP Part 2.2.3.c.i); (2) where sediment has been tracked-out from the site onto paved roads, sidewalks, or other paved areas (CGP Part 2.2.4.d); (3) for inlet protection measures, when sediment accumulates, the filter becomes clogged, and/or performance is compromised (CGP Part 2.2.10.b); and (4) for sediment basins, as necessary to maintain at least half of the design capacity of the basin (CGP Part 2.2.12.f)

³ If a condition on your site requires a corrective action, you must also fill out a corrective action log found at https://www.epa.gov/npdes/construction-general-permit-resources-tools-and-templates. See CGP Part 5.4 for more information.

Section C – Condition and Effectiveness of Pollution Prevention (P2) Practices and Controls (CGP Part 2.3) (Insert additional rows if needed)					
Type and Location of P2 Practices and Controls	Conditions Requiring Routine Maintenance? ¹	If "Yes," How Many Times (Including This Occurrence) Has This Condition Been Identified?	Conditions Requiring Corrective Action? ^{2, 3}	Date on Which Condition First Observed (If Applicable)?	Description of Conditions Observed
Sanitary waste facilities, project wide	☐ Yes ☒ No	N/A	☐ Yes ☒ No	N/A	No issues observed.
2. Storage handling of materials	☐ Yes ☒ No	N/A	☐ Yes ☒ No	N/A	No issues observed.
3. Sediment tracking/street sweeping	☐ Yes ☒ No	N/A	☐ Yes ☒ No	N/A	No issues observed.
4. Concrete washout station at Sudbury Substation	□ Yes ⊠ No	N/A	☐ Yes ☒ No	N/A	Designated concrete washout station in the parking/storage area above the Sudbury Substation has been removed.
5. Concrete washout stations for bridge 127	☐ Yes ⊠ No	N/A	□ Yes ⊠ No	N/A	Designated concrete washout pits is installed in segment 14 for work at bridge 127. Pit formerly installed in segment 13 has been displaced but all concrete is dry.

If the same routine maintenance was found to be necessary three or more times for the same control at the same location (including this occurrence), follow the corrective action requirements and record the required information in your corrective action log, or describe here why you believe the specific condition should still be addressed as routine maintenance:

Section D – Stabilization of Exposed Soil (CGP Part 2.2.14) (Insert additional rows if needed)					
Specific Location That Has Been or Will Be Stabilized	Stabilization Method and Applicable Deadline	Stabilization Initiated?	Final Stabilization Criteria Met?	Final Stabilization Photos Taken?	Notes
1. Areas where invasive plant removal has been completed at west end of segment 14 (Approximately Sta. #725+75- 733/ Sta. #434-443)	Seed and straw Stabilization deadline is 7 days.	✓ Yes □ No If "Yes," date initiated: 7/24/2023	☐ Yes ☒ No If "Yes," date criteria met:	☐ Yes ☒ No	Seed and straw have been applied to areas where invasive plant removal has been completed at west end of segment 14.
2. Areas where invasive species removal has been completed to date near bridge 128 within segments 7 & 8	Seed and straw Stabilization deadline is 7 days.	✓ Yes □ No If "Yes," date initiated: 8/04/2023	☐ Yes ☒ No If "Yes," date criteria met:	□ Yes ⊠ No	Seed & straw have been applied to areas where invasive plants have been removed near bridge 128 within segment 7 & 8.
3. Areas where invasive species removal has been completed in segment 11	Seed and straw Stabilization deadline is 7 days.	✓ Yes □ No If "Yes," date initiated: 9/18/2023	☐ Yes ☒ No If "Yes," date criteria met:	□ Yes ⊠ No	Seed & straw have been applied to areas where invasive plants have been removed in segment 11.
Areas where invasive species removal has been completed in segment 10	Seed and straw Stabilization deadline is 7 days.	✓ Yes □ No If "Yes," date initiated: 9/19/2023	☐ Yes ☒ No If "Yes," date criteria met:	☐ Yes ☒ No	Seed & straw have been applied to areas where invasive plants have been removed in segment 10.
5. Areas where invasive species removal has been completed in segments 8 & 9	Seed and straw Stabilization deadline is 7 days.	Yes □ No If "Yes," date initiated: 10/03/2023	☐ Yes ☒ No If "Yes," date criteria met:	☐ Yes ☒ No	Seed & straw have been applied to areas where invasive plants have been removed in segments 8 and 9.
6. Wetland replication area within segment 14	Seed and straw Stabilization deadline is 7 days.	✓ Yes □ No If "Yes," date initiated: 10/31/2023	☐ Yes ☒ No If "Yes," date criteria met:	☐ Yes ☒ No	Seed & straw have been applied to the wetland replication area within segment 14.

Section E – Description of Discharges (CGP Part 4.6.2) (Insert additional rows if needed)				
Was a discharge (not includin	ag dewatering) occurring from any part of your site at the time of the inspection? $^4 \Box \text{ Yes} \boxtimes \text{ No}$			
 The visual quality of the characteristics of pollutants. 	of the discharge, including color; odor; floating, settled, or suspended solids; foam; oil sheen; and other indicators of stormwater ollutant characteristics that are visible from your site and attributable to your discharge in receiving waters or in other constructed or			
Discharge Location	Observations			
1.				
2.				
3.				
4.				
5.				

⁴ If a dewatering discharge was occurring, you must conduct a dewatering inspection pursuant to CGP Part 4.3.2 and complete a separate dewatering inspection report.

Section F – Signature and Certification (CGP Part 4.7.2)

"I certify under penalty of law that this document and all attachments were prepared under my direction or supervision in accordance with a system designed to assure that qualified personnel properly gathered and evaluated the information contained therein. Based on my inquiry of the person or persons who manage the system, or those persons directly responsible for gathering the information, the information contained is, to the best of my knowledge and belief, true, accurate, and complete. I have no personal knowledge that the information submitted is other than true, accurate, and complete. I am aware that there are significant penalties for submitting false information, including the possibility of fine and imprisonment for knowing violations."

MANDATORY: Signature of Operator or "Duly Authorized Representative:"			
Signature: Matthew Devlin	Date: 11-22-2023		
Printed Name: Matt Devlin	Affiliation: Senior Environmental Specialist - Licensing & Permitting - Eversource		
OPTIONAL: Signature of Contractor or Subcontractor			
Signature: Date: 11-22-2023			
Printed Name: Ariel Leclerc, CESSWI, QCIS, QPSWPPP	Affiliation: Compliance Monitor		

Epsilon ASSOCIATES INC.		F	PHOTOGRAPHIC LOG
Client Name: Eversource	Site Location: Sudbury Reliability Project	to Hudson Transmission	Town: Sudbury
Photo No.: 1 Date: 11-22-2023			
Description:			
View of rain gauge at Sudbury Substation. 0.75" observed in gauge at 2:15pm. Facing south.			

Client Name: Eversource Site Location: Sudbury to Hudson Transmission Reliability Project Photo No.: 2 Date: 11-22-2023 Description: View of Bond's work area in segment 14. No dewatering occurred today. Facing west.

Epsilon

PHOTOGRAPHIC LOG

Client Name: Eversource

Site Location: Sudbury to Hudson Transmission Reliability Project

Town: Sudbury

Photo No.: 3

Date: 11-22-2023

Description:

View of bridge 127. Facing west.



Epsilon

PHOTOGRAPHIC LOG

Client Name: Eversource

Site Location: Sudbury to Hudson Transmission Reliability Project

Town: Sudbury

Photo No.: 4 Date: 11-22-2023

Description:

View of culvert area and Type B E&S controls in segment 12. Facing west.





PHOTOGRAPHIC LOG

Site Location: Sudbury to Hudson Transmission **Reliability Project**

Town: Sudbury

Photo No.: 5

Date: 11-22-2023

Description:

View of ET&L conducting site work and Type B E&S controls in segment 11. Facing east.



PHOTOGRAPHIC LOG

Client Name: Eversource

Site Location: Sudbury to Hudson Transmission **Reliability Project**

Town: Sudbury

Photo No.: 6 Date: 11-22-2023

Description:

View of Dudley Brook culvert area in segment 10. Facing west.





PHOTOGRAPHIC LOG

Client Name: Eversource

Site Location: Sudbury to Hudson Transmission Reliability Project

Town: Sudbury

Photo No.: 7

Date: 11-22-2023

Description:

View of collapsed culvert area in segment 9. Facing west.



Epsilon ASSOCIATES INC.

PHOTOGRAPHIC LOG

Client Name: Eversource

Site Location: Sudbury to Hudson Transmission Reliability Project

Town: Sudbury

Photo No.: 8 Date: 11-22-2023

Description:

View of Bridge 128. Facing east.



Section A – Dewatering Discharges (CGP Part 4.6.3) Complete this section within 24 hours of completing the inspection. (If necessary, complete additional inspection reports for each separate inspection location.)			
Inspector	Information		
Inspector Name: Mary Toner (AECOM), EPA (CGP) Site Inspector Title: Biologist I/Compliance Monitor			
Company Name: AECOM	Email: mary.toner@aecom.com		
Address: 9 Jonathan Bourne Drive, Pocasset, MA 02559	Phone Number: 774-255-0331		
Inspection Details			
Inspection Date: 11/20/23	Inspection Location: Cofferdam off Fort Meadow Brook at Bridge 130 segment 3 side.		
Discharge Start Time: 12:00 AM (midnight)	Discharge End Time: 12:00 AM (midnight)		
Rate of Discharge (gallons per day): 188,640 (131 gallons per minute)	Corrective Action Required?¹ ☐ Yes ⊠ No		
Describe Indicators of Pollutant Discharge at Point of Dewatering Discharge:1			

Turbidity sampling conducted, dewatering setup to discharge from dewatering within segment 3 at bridge 130. Turbidity sampling < 50 NTUs (early morning sampling) & < 50 NTUs (late day sampling). Dewatering conducted to remove water from within the cofferdam off Fort Meadow Brook (segment 3 side).

Attach Photographs of:

- 1. Dewatering water prior to treatment by a dewatering control(s) and the final discharge after treatment; and
- 2. Dewatering control(s); and
- 3. Point of discharge to any receiving waters flowing through or immediately adjacent to the site and/or to constructed or natural site drainage features, storm drain inlets, and other conveyances to receiving waters.

- a sediment plume, suspended solids, unusual color, presence of odor, decreased clarity, or presence of foam; or
- a visible sheen on the water surface or visible oily deposits on the bottom or shoreline of the receiving water.

¹ If you observe any of the following indicators of pollutant discharge, you are required to take corrective action under Part 5.1.5.b:

Section B – Signature and Certification (CGP Part 4.7.2)

"I certify under penalty of law that this document and all attachments were prepared under my direction or supervision in accordance with a system designed to assure that qualified personnel properly gathered and evaluated the information contained therein. Based on my inquiry of the person or persons who manage the system, or those persons directly responsible for gathering the information, the information contained is, to the best of my knowledge and belief, true, accurate, and complete. I have no personal knowledge that the information submitted is other than true, accurate, and complete. I am aware that there are significant penalties for submitting false information, including the possibility of fine and imprisonment for knowing violations."

MANDATORY: Signature of Operator or "Duly Authorized Representative:"			
Signature: Matthew Devlin Date: 11-20-23			
Printed Name: Matt Devlin	Affiliation: Senior Environmental Specialist - Licensing & Permitting - Eversource		
OPTIONAL: Signature of Contractor or Subcontractor			
Signature: Date: 11-20-23			
Printed Name: Mary Toner, EPA (CGP) Site Inspector	Affiliation: Biologist I/Compliance Monitor		

Epsilon

PHOTOGRAPHIC LOG

Client Name: Eversource

Site Location: Sudbury to Hudson Transmission Reliability Project

Town: Hudson

Photo No.: 1

Date: 11/20/2023

Description:

View of area being pumped (i.e., cofferdam within segment 3 off Fort Meadow Brook), looking westward.



EpsilonASSOCIATES INC.

PHOTOGRAPHIC LOG

Client Name: Eversource

e Site Location: Sudbury to Hudson Transmission Reliability Project

Town: Hudson

Photo No.: 2

Date: 11/20/2023

Description:

Segment 3. View of dewatering operation. Looking eastward.



PHOTOGRAPHIC LOG

Client Name: Eversource

Site Location: Sudbury to Hudson Transmission **Reliability Project**

Town: Hudson

Photo No.: 3

Date:

11/20/2023

Description:

Segment 3. View of discharge dewatering operation, looking eastward. Hosing bypasses frack tank, frack tank not in use.



PHOTOGRAPHIC LOG

Client Name: Eversource

Site Location: Sudbury to Hudson Transmission **Reliability Project**

Town: Hudson

Photo No.: 4

Date:

11/20/2023

Description:

Segment 3. View of discharge from bag/bales to adjacent work area, looking eastward. Water discharge to bag intermittent. Discharge from corral to work area (foreground).



Section A – Dewatering Discharges (CGP Part 4.6.3) Complete this section <u>within 24 hours</u> of completing the inspection. (If necessary, complete additional inspection reports for each separate inspection location.)		
Inspector Information		
Inspector Name: Ariel Leclerc	Title: Compliance Monitor, CESSWI, QCIS, QPSWPPP	
Company Name: SWCA Environmental Consultants	Email: ariel.leclerc@swca.com	
Address: 153 Cordaville Road, Suite 130, Southborough, MA 01772	Phone Number: 401-496-8471	
Inspection Details		
Inspection Date: 11/20/2023	Inspection Location: Segment 14	
Discharge Start Time: 8:55am	Discharge End Time: 2:30pm	
Rate of Discharge (gallons per day): 50,400 (35 gallons per minute)	Corrective Action Required?¹ ☐ Yes ⊠ No	
Describe Indicators of Pollutant Discharge at Point of Dewatering Discharge:1		

Dewatering was necessary in trench for conduit work in segment 14. Dewatering setup to corral/bag within work area. Discharge from corral appeared turbid. Turbidity reading was higher than 50 NTUs, but discharge did not appear to be leaving the site.

Attach Photographs of:

- 1. Dewatering water prior to treatment by a dewatering control(s) and the final discharge after treatment; and
- 2. Dewatering control(s); and
- 3. Point of discharge to any receiving waters flowing through or immediately adjacent to the site and/or to constructed or natural site drainage features, storm drain inlets, and other conveyances to receiving waters.

- a sediment plume, suspended solids, unusual color, presence of odor, decreased clarity, or presence of foam; or
- a visible sheen on the water surface or visible oily deposits on the bottom or shoreline of the receiving water.


¹ If you observe any of the following indicators of pollutant discharge, you are required to take corrective action under Part 5.1.5.b:

Section B – Signature and Certification (CGP Part 4.7.2)

"I certify under penalty of law that this document and all attachments were prepared under my direction or supervision in accordance with a system designed to assure that qualified personnel properly gathered and evaluated the information contained therein. Based on my inquiry of the person or persons who manage the system, or those persons directly responsible for gathering the information, the information contained is, to the best of my knowledge and belief, true, accurate, and complete. I have no personal knowledge that the information submitted is other than true, accurate, and complete. I am aware that there are significant penalties for submitting false information, including the possibility of fine and imprisonment for knowing violations."

MANDATORY: Signature of Operator or "Duly Authorized Representative:"	
Signature: Matthew Devlin	Date: 11/20/2023
Printed Name: Matt Devlin	Affiliation: Senior Environmental Specialist- Licensing and Permitting- Eversource
OPTIONAL: Signature of Contractor or Subcontractor	
Signature:	Date: 11/20/2023
Avril C. Le auer	
Printed Name: Ariel Leclerc, CESSWI, QCIS, QPSWPPP	Affiliation: SWCA Environmental Consultants- Compliance Monitor

Client Name: Eversource Site Location: Sudbury to Hudson Transmission Reliability Project Town: Sudbury Town: Sudbury



Epsilon

PHOTOGRAPHIC LOG

Client Name: Eversource

Site Location: Sudbury to Hudson Transmission Reliability Project

Town: Sudbury

Photo No.: 3

Date: 11/20/2023

Description:

View of dewatering controls (straw bale corral with filter fabric and silt bag). Facing east.



Epsilon ASSOCIATES INC.

PHOTOGRAPHIC LOG

Client Name: Eversource

Site Location: Sudbury to Hudson Transmission Reliability Project

Town: Sudbury

Photo No.: 4

Date:

11/20/2023

Description:

Additional view of dewatering controls (straw bale corral with filter fabric and silt bag) and discharge from corral. Discharge was directed into infiltration swales on both sides of corral. Turbidity reading was higher than 50 NTUs, but discharge did not appear to be leaving the site. Facing east.



Section A – Dewatering Discharges (CGP Part 4.6.3) Complete this section <u>within 24 hours</u> of completing the inspection. (If necessary, complete additional inspection reports for each separate inspection location.)		
Inspector Information		
Inspector Name: Mary Toner (AECOM), EPA (CGP) Site Inspector	Title: Biologist I/Compliance Monitor	
Company Name: AECOM	Email: mary.toner@aecom.com	
Address: 9 Jonathan Bourne Drive, Pocasset, MA 02559	Phone Number: 774-255-0331	
Inspection Details		
Inspection Date: 11/21/23	Inspection Location: Cofferdam off Fort Meadow Brook at Bridge 130 segment 3 side.	
Discharge Start Time: 12:00 AM (midnight)	Discharge End Time: 12:00 AM (midnight)	
Rate of Discharge (gallons per day): 188,640 (131 gallons per minute)	Corrective Action Required?¹ ☐ Yes ⊠ No	
Describe Indicators of Pollutant Discharge at Point of Dewatering Discharge:1		

Turbidity sampling conducted, dewatering setup to discharge from dewatering within segment 3 at bridge 130. Turbidity sampling < 50 NTUs (early morning sampling) & < 50 NTUs (late day sampling). Dewatering conducted to remove water from within the cofferdam off Fort Meadow Brook (segment 3 side).

Attach Photographs of:

- 1. Dewatering water prior to treatment by a dewatering control(s) and the final discharge after treatment; and
- 2. Dewatering control(s); and
- 3. Point of discharge to any receiving waters flowing through or immediately adjacent to the site and/or to constructed or natural site drainage features, storm drain inlets, and other conveyances to receiving waters.

- a sediment plume, suspended solids, unusual color, presence of odor, decreased clarity, or presence of foam; or
- a visible sheen on the water surface or visible oily deposits on the bottom or shoreline of the receiving water.

¹ If you observe any of the following indicators of pollutant discharge, you are required to take corrective action under Part 5.1.5.b:

Section B – Signature and Certification (CGP Part 4.7.2)

"I certify under penalty of law that this document and all attachments were prepared under my direction or supervision in accordance with a system designed to assure that qualified personnel properly gathered and evaluated the information contained therein. Based on my inquiry of the person or persons who manage the system, or those persons directly responsible for gathering the information, the information contained is, to the best of my knowledge and belief, true, accurate, and complete. I have no personal knowledge that the information submitted is other than true, accurate, and complete. I am aware that there are significant penalties for submitting false information, including the possibility of fine and imprisonment for knowing violations."

MANDATORY: Signature of Operator or "Duly Authorized Representative:"	
Signature: Matthew Devlin	Date: 11-21-23
Printed Name: Matt Devlin	Affiliation: Senior Environmental Specialist - Licensing & Permitting - Eversource
OPTIONAL: Signature of Contractor or Subcontractor	
Signature: Many fine	Date: 11-21-23
Printed Name: Mary Toner, EPA (CGP) Site Inspector	Affiliation: Biologist I/Compliance Monitor

Epsilon

PHOTOGRAPHIC LOG

Client Name: Eversource

Site Location: Sudbury to Hudson Transmission Reliability Project

Site Location: Sudbury to Hudson Transmission

Town: Hudson

Photo No.: 1

Date: 11/21/2023

Description:

View of area being pumped (i.e., cofferdam within segment 3 off Fort Meadow Brook), looking westward.



Epsilon

PHOTOGRAPHIC LOG

Client Name: Eversource

. _______

Date:

Reliability Project

Town: Hudson

Photo No.: 2

11/21/2023

Description:

Segment 3. View of dewatering operation. Looking eastward.



PHOTOGRAPHIC LOG

Client Name: Eversource

Site Location: Sudbury to Hudson Transmission **Reliability Project**

Town: Hudson

Photo No.: 3

Date: 11/21/2023

Description:

Segment 3. View of discharge dewatering operation, looking eastward. Hosing bypasses frack tank, frack tank not in use.



PHOTOGRAPHIC LOG

Client Name: Eversource

Site Location: Sudbury to Hudson Transmission **Reliability Project**

Town: Hudson

Photo No.: 4

Date:

11/21/2023

Description:

Segment 3. View of discharge from bag/bales to adjacent work area, looking eastward. Water discharge to bag intermittent. Discharge from corral to work area (foreground). Bag to be replaced at end of work day.



Section A – Dewatering Discharges (CGP Part 4.6.3) Complete this section within 24 hours of completing the inspection. (If necessary, complete additional inspection reports for each separate inspection location.)		
Inspector Information		
Inspector Name: Ariel Leclerc	Title: Compliance Monitor, CESSWI, QCIS, QPSWPPP	
Company Name: SWCA Environmental Consultants	Email: ariel.leclerc@swca.com	
Address: 153 Cordaville Road, Suite 130, Southborough, MA 01772	Phone Number: 401-496-8471	
Inspection Details		
Inspection Date: 11/21/2023	Inspection Location: Segment 14	
Discharge Start Time: 7:30am	Discharge End Time: 2:30pm	
Rate of Discharge (gallons per day): 50,400 (35 gallons per minute)	Corrective Action Required?¹ ☐ Yes ⊠ No	
Describe Indicators of Pollutant Discharge at Point of Dewatering Discharge:		

Dewatering was necessary in trench for conduit work in segment 14. Dewatering setup to corral/bag within work area. Discharge from corral appeared turbid. Turbidity reading was higher than 50 NTUs, but discharge did not appear to be leaving the site.

Attach Photographs of:

- 1. Dewatering water prior to treatment by a dewatering control(s) and the final discharge after treatment; and
- 2. Dewatering control(s); and
- 3. Point of discharge to any receiving waters flowing through or immediately adjacent to the site and/or to constructed or natural site drainage features, storm drain inlets, and other conveyances to receiving waters.

- a sediment plume, suspended solids, unusual color, presence of odor, decreased clarity, or presence of foam; or
- a visible sheen on the water surface or visible oily deposits on the bottom or shoreline of the receiving water.

¹ If you observe any of the following indicators of pollutant discharge, you are required to take corrective action under Part 5.1.5.b:

Section B – Signature and Certification (CGP Part 4.7.2)

"I certify under penalty of law that this document and all attachments were prepared under my direction or supervision in accordance with a system designed to assure that qualified personnel properly gathered and evaluated the information contained therein. Based on my inquiry of the person or persons who manage the system, or those persons directly responsible for gathering the information, the information contained is, to the best of my knowledge and belief, true, accurate, and complete. I have no personal knowledge that the information submitted is other than true, accurate, and complete. I am aware that there are significant penalties for submitting false information, including the possibility of fine and imprisonment for knowing violations."

MANDATORY: Signature of Operator or "Duly Authorized Representative:"	
Signature: Matthew Devlin	Date: 11/21/2023
Printed Name: Matt Devlin	Affiliation: Senior Environmental Specialist- Licensing and Permitting- Eversource
OPTIONAL: Signature of Contractor or Subcontractor	
Signature:	Date: 11/21/2023
Avril C. Le auer	
Printed Name: Ariel Leclerc, CESSWI, QCIS, QPSWPPP	Affiliation: SWCA Environmental Consultants- Compliance Monitor

Client Name: Eversource Site Location: Sudbury to Hudson Transmission Reliability Project Photo No.: 1 Date: 11/21/2023 Description: View of Bond working in trench in segment 14. Facing west.

Client Name: Eversource Site Location: Sudbury to Hudson Transmission Reliability Project Photo No.: 2 Date: 11/21/2023 Description: View of pump in trench. Water appeared turbid prior to treatment.

Epsilon

PHOTOGRAPHIC LOG

Client Name: Eversource

Site Location: Sudbury to Hudson Transmission Reliability Project

Town: Sudbury

Photo No.: 3

Date: 11/21/2023

Description:

View of dewatering controls (straw bale corral with filter fabric and silt bag). Facing east.



Epsilon

PHOTOGRAPHIC LOG

Client Name: Eversource

Lveisouice

Site Location: Sudbury to Hudson Transmission Reliability Project

Town: Sudbury

Photo No.: 4

Date: 11/21/2023

Description:

View of discharge from corral. Discharge was directed into infiltration swales on both sides of corral. Turbidity reading was higher than 50 NTUs, but discharge did not appear to be leaving the site. Facing east.



Section A – Dewatering Discharges (CGP Part 4.6.3) Complete this section within 24 hours of completing the inspection. (If necessary, complete additional inspection reports for each separate inspection location.)		
Inspector Information		
Inspector Name: Mary Toner (AECOM), EPA (CGP) Site Inspector	Title: Biologist I/Compliance Monitor	
Company Name: AECOM	Email: mary.toner@aecom.com	
Address: 9 Jonathan Bourne Drive, Pocasset, MA 02559	Phone Number: 774-255-0331	
Inspection Details		
Inspection Date: 11/22/23	Inspection Location: Cofferdam off Fort Meadow Brook at Bridge 130 segment 3 side.	
Discharge Start Time: 12:00 AM (midnight)	Discharge End Time: 12:00 AM (midnight)	
Rate of Discharge (gallons per day): 188,640 (131 gallons per minute)	Corrective Action Required?¹ ☐ Yes ⊠ No	
Describe Indicators of Pollutant Discharge at Point of Dewatering Discharge:1		

Turbidity sampling conducted, dewatering setup to discharge from dewatering within segment 3 at bridge 130. Turbidity sampling < 50 NTUs (early morning sampling) & < 50 NTUs (late day sampling). Dewatering conducted to remove water from within the cofferdam off Fort Meadow Brook (segment 3 side).

Attach Photographs of:

- 1. Dewatering water prior to treatment by a dewatering control(s) and the final discharge after treatment; and
- 2. Dewatering control(s); and
- 3. Point of discharge to any receiving waters flowing through or immediately adjacent to the site and/or to constructed or natural site drainage features, storm drain inlets, and other conveyances to receiving waters.

- a sediment plume, suspended solids, unusual color, presence of odor, decreased clarity, or presence of foam; or
- a visible sheen on the water surface or visible oily deposits on the bottom or shoreline of the receiving water.

¹ If you observe any of the following indicators of pollutant discharge, you are required to take corrective action under Part 5.1.5.b:

Section B – Signature and Certification (CGP Part 4.7.2)

"I certify under penalty of law that this document and all attachments were prepared under my direction or supervision in accordance with a system designed to assure that qualified personnel properly gathered and evaluated the information contained therein. Based on my inquiry of the person or persons who manage the system, or those persons directly responsible for gathering the information, the information contained is, to the best of my knowledge and belief, true, accurate, and complete. I have no personal knowledge that the information submitted is other than true, accurate, and complete. I am aware that there are significant penalties for submitting false information, including the possibility of fine and imprisonment for knowing violations."

MANDATORY: Signature of Operator or "Duly Authorized Representative:"	
Signature: Matthew Devlin	Date: 11-22-23
Printed Name: Matt Devlin	Affiliation: Senior Environmental Specialist - Licensing & Permitting - Eversource
OPTIONAL: Signature of Contractor or Subcontractor	
Signature: Manyam	Date: 11-22-23
Printed Name: Mary Toner, EPA (CGP) Site Inspector	Affiliation: Biologist I/Compliance Monitor

Epsilon

PHOTOGRAPHIC LOG

Client Name: Eversource

Site Location: Sudbury to Hudson Transmission Reliability Project

Site Location: Sudbury to Hudson Transmission

Town: Hudson

Photo No.: 1

Date: 11/22/2023

Description:

View of area being pumped (i.e., cofferdam within segment 3 off Fort Meadow Brook), looking westward.



Epsilon

PHOTOGRAPHIC LOG

Client Name: Eversource

. _______

Reliability Project

Town: Hudson

Photo No.: 2

Date: 11/22/2023

Description:

Segment 3. View of dewatering operation. Looking eastward.



Epsilon

PHOTOGRAPHIC LOG

Client Name: Eversource

Site Location: Sudbury to Hudson Transmission Reliability Project

Town: Hudson

Photo No.: 3

Date: 11/21/2023

Description:

Segment 3. View of discharge dewatering operation, looking westward. Hosing bypasses frack tank, frack tank not in use.



Epsilon

PHOTOGRAPHIC LOG

Client Name: Eversource

Site Location: Sudbury to Hudson Transmission Reliability Project

Town: Hudson

Photo No.: 4

Date: 11/22/2023

Description:

Segment 3. View of discharge from bag/bales to adjacent work area, looking eastward. Water discharge to forward bag, intermittent. Discharge from corral to work area (foreground)...



Section A – Dewatering Discharges (CGP Part 4.6.3) Complete this section within 24 hours of completing the inspection. (If necessary, complete additional inspection reports for each separate inspection location.)		
Inspector Information		
Inspector Name: Ariel Leclerc	Title: Compliance Monitor, CESSWI, QCIS, QPSWPPP	
Company Name: SWCA Environmental Consultants	Email: ariel.leclerc@swca.com	
Address: 153 Cordaville Road, Suite 130, Southborough, MA 01772	Phone Number: 401-496-8471	
Inspection Details		
Inspection Date: 11/23/2023	Inspection Location: Bridge 130 work off Fort Meadow Brook- Segment 3	
Discharge Start Time: 12:00am (midnight)	Discharge End Time: 12:00am (midnight)	
Rate of Discharge (gallons per day): 188,640 (131 gallons per minute)	Corrective Action Required?¹ ☐ Yes ⊠ No	
Describe Indicators of Pollutant Discharge at Point of Dewatering Discharge:		

Describe Indicators of Pollutant Discharge at Point of Dewatering Discharge:

Dewatering setup to corral/bag within work area east of the bridge 130 work. Frac tank is present at this location but is not currently being used.

Dewatering conducted to remove water from cofferdam off Fort Meadow Brook. Pump turned on at 10:09am on 11/08/2023 and will be left on until bridge work is completed in this area. Discharge appeared mostly clear. Turbidity sampling conducted and reading was below 50 NTUs.

- 1. Dewatering water prior to treatment by a dewatering control(s) and the final discharge after treatment; and
- 2. Dewatering control(s); and
- 3. Point of discharge to any receiving waters flowing through or immediately adjacent to the site and/or to constructed or natural site drainage features, storm drain inlets, and other conveyances to receiving waters.

- a sediment plume, suspended solids, unusual color, presence of odor, decreased clarity, or presence of foam; or
- a visible sheen on the water surface or visible oily deposits on the bottom or shoreline of the receiving water.

¹ If you observe any of the following indicators of pollutant discharge, you are required to take corrective action under Part 5.1.5.b:

Section B – Signature and Certification (CGP Part 4.7.2)

MANDATORY: Signature of Operator or "Duly Authorized Representative:"		
Signature:	Date: 11/23/2023	
Matthew Devlin		
Printed Name: Matt Devlin	Affiliation: Senior Environmental Specialist- Licensing and Permitting- Eversource	
OPTIONAL: Signature of Contractor or Subcontractor		
Signature:	Date: 11/23/2023	
Avril C. Le auer		
Printed Name: Ariel Leclerc, CESSWI, QCIS, QPSWPPP	Affiliation: SWCA Environmental Consultants- Compliance Monitor	

Epsilon

PHOTOGRAPHIC LOG

Client Name: Eversource

Site Location: Sudbury to Hudson Transmission Reliability Project

Town: Hudson

Photo No.: 1

Date: 11/23/2023

Description:

View of work area and pumping operation at bridge 130 in segment 3. Facing west.



Epsilon

PHOTOGRAPHIC LOG

Client Name: Eversource

ource Site Location: Sudbury to Hudson Transmission Reliability Project

Town: Hudson

Photo No.: 2

Date: 11/23/2023

Description:



Epsilon

PHOTOGRAPHIC LOG

Client Name: Eversource

Site Location: Sudbury to Hudson Transmission Reliability Project

Town: Hudson

Photo No.: 3

Date: 11/23/2023

Description:

View of dewatering controls (straw bale corral with filter fabric, stone, and silt bag). Facing east.



EpsilonASSOCIATES INC.

PHOTOGRAPHIC LOG

Client Name: Eversource

Site Location: Sudbury to Hudson Transmission Reliability Project

Town: Hudson

Photo No.: 4

Date: 11/23/2023

Description:

View of discharge from controls. Discharge appeared mostly clear. Turbidity reading was below 50 NTUs. Discharge did not appear to be leaving the project at time of inspection. Facing east.



Section A – Dewatering Discharges (CGP Part 4.6.3) Complete this section within 24 hours of completing the inspection. (If necessary, complete additional inspection reports for each separate inspection location.)		
Inspector Information		
Inspector Name: Ariel Leclerc	Title: Compliance Monitor, CESSWI, QCIS, QPSWPPP	
Company Name: SWCA Environmental Consultants	Email: ariel.leclerc@swca.com	
Address: 153 Cordaville Road, Suite 130, Southborough, MA 01772	Phone Number: 401-496-8471	
Inspection Details		
Inspection Date: 11/24/2023	Inspection Location: Bridge 130 work off Fort Meadow Brook- Segment 3	
Discharge Start Time: 12:00am (midnight)	Discharge End Time: 12:00am (midnight)	
Rate of Discharge (gallons per day): 188,640 (131 gallons per minute)	Corrective Action Required?¹ ☐ Yes ⊠ No	
Describe Indicators of Pollutant Discharge at Point of Dewatering Discharge:	·	

Dewatering setup to corral/bag within work area east of the bridge 130 work. Frac tank is present at this location but is not currently being used. Dewatering conducted to remove water from cofferdam off Fort Meadow Brook. Pump turned on at 10:09am on 11/08/2023 and will be left on until bridge work is completed in this area. Discharge appeared mostly clear. Turbidity sampling conducted and reading was below 50 NTUs.

- 1. Dewatering water prior to treatment by a dewatering control(s) and the final discharge after treatment; and
- 2. Dewatering control(s); and
- 3. Point of discharge to any receiving waters flowing through or immediately adjacent to the site and/or to constructed or natural site drainage features, storm drain inlets, and other conveyances to receiving waters.

- a sediment plume, suspended solids, unusual color, presence of odor, decreased clarity, or presence of foam; or
- a visible sheen on the water surface or visible oily deposits on the bottom or shoreline of the receiving water.

¹ If you observe any of the following indicators of pollutant discharge, you are required to take corrective action under Part 5.1.5.b:

Section B – Signature and Certification (CGP Part 4.7.2)

MANDATORY: Signature of Operator or "Duly Authorized Representative:"		
Signature: Matthew Devlin	Date: 11/24/2023	
Printed Name: Matt Devlin	Affiliation: Senior Environmental Specialist- Licensing and Permitting- Eversource	
OPTIONAL: Signature of Contractor or Subcontractor		
Signature:	Date: 11/24/2023	
Anil C. Le auer		
Printed Name: Ariel Leclerc, CESSWI, QCIS, QPSWPPP	Affiliation: SWCA Environmental Consultants- Compliance Monitor	

Epsilon

PHOTOGRAPHIC LOG

Client Name: Eversource

Site Location: Sudbury to Hudson Transmission Reliability Project

Town: Hudson

Photo No.: 1

Date: 11/24/2023

Description:

View of work area and pumping operation at bridge 130 in segment 3. Facing west.



Epsilon

PHOTOGRAPHIC LOG

Client Name: Eversource

Site Location: Sudbury to Hudson Transmission Reliability Project

Town: Hudson

Photo No.: 2

Date: 11/24/2023

Description:



PHOTOGRAPHIC LOG

Client Name: Eversource

Site Location: Sudbury to Hudson Transmission **Reliability Project**

Town: Hudson

Photo No.: 3

Date: 11/24/2023

Description:

View of dewatering controls (straw bale corral with filter fabric, stone, and silt bag). Facing east.



PHOTOGRAPHIC LOG

Client Name: Eversource

Site Location: Sudbury to Hudson Transmission **Reliability Project**

Town: Hudson

Photo No.: 4

Date: 11/24/2023

Description:

View of discharge from controls. Discharge appeared mostly clear. Turbidity reading was below 50 NTUs. Discharge did not appear to be leaving the project at time of inspection. Facing east.



Section A – Dewatering Discharges (CGP Part 4.6.3) Complete this section within 24 hours of completing the inspection. (If necessary, complete additional inspection reports for each separate inspection location.)		
Inspector Information		
Inspector Name: Ariel Leclerc	Title: Compliance Monitor, CESSWI, QCIS, QPSWPPP	
Company Name: SWCA Environmental Consultants	Email: ariel.leclerc@swca.com	
Address: 153 Cordaville Road, Suite 130, Southborough, MA 01772	Phone Number: 401-496-8471	
Inspection Details		
Inspection Date: 11/25/2023	Inspection Location: Bridge 130 work off Fort Meadow Brook- Segment 3	
Discharge Start Time: 12:00am (midnight)	Discharge End Time: 12:00am (midnight)	
Rate of Discharge (gallons per day): 188,640 (131 gallons per minute)	Corrective Action Required?¹ ☐ Yes ⊠ No	
Describe Indicators of Pollutant Discharge at Point of Dewatering Discharge:		

Describe Indicators of Pollutant Discharge at Point of Dewatering Discharge:

Dewatering setup to corral/bag within work area east of the bridge 130 work. Frac tank is present at this location but is not currently being used.

Dewatering conducted to remove water from cofferdam off Fort Meadow Brook. Pump turned on at 10:09am on 11/08/2023 and will be left on until bridge work is completed in this area. Discharge appeared mostly clear. Turbidity sampling conducted and reading was below 50 NTUs.

- 1. Dewatering water prior to treatment by a dewatering control(s) and the final discharge after treatment; and
- 2. Dewatering control(s); and
- 3. Point of discharge to any receiving waters flowing through or immediately adjacent to the site and/or to constructed or natural site drainage features, storm drain inlets, and other conveyances to receiving waters.

- a sediment plume, suspended solids, unusual color, presence of odor, decreased clarity, or presence of foam; or
- a visible sheen on the water surface or visible oily deposits on the bottom or shoreline of the receiving water.

¹ If you observe any of the following indicators of pollutant discharge, you are required to take corrective action under Part 5.1.5.b:

Section B – Signature and Certification (CGP Part 4.7.2)

MANDATORY: Signature of Operator or "Duly Authorized Representative:"		
Signature:	Date: 11/25/2023	
Matthew Devlin		
Printed Name: Matt Devlin	Affiliation: Senior Environmental Specialist- Licensing and Permitting- Eversource	
OPTIONAL: Signature of Contractor or Subcontractor		
Signature:	Date: 11/25/2023	
Avril C. Le auer		
Printed Name: Ariel Leclerc, CESSWI, QCIS, QPSWPPP	Affiliation: SWCA Environmental Consultants- Compliance Monitor	

Epsilon

PHOTOGRAPHIC LOG

Client Name: Eversource

Site Location: Sudbury to Hudson Transmission Reliability Project

Town: Hudson

Photo No.: 1

Date: 11/25/2023

Description:

View of work area and pumping operation at bridge 130 in segment 3. Facing west.



Epsilon

PHOTOGRAPHIC LOG

Client Name: Eversource

Reliability Project

Site Location: Sudbury to Hudson Transmission Town: Hudson

Photo No.: 2

Date: 11/25/2023

Description:



Epsilon

PHOTOGRAPHIC LOG

Client Name: Eversource

Site Location: Sudbury to Hudson Transmission Reliability Project

Town: Hudson

Photo No.: 3

Date: 11/25/2023

Description:

View of dewatering controls (straw bale corral with filter fabric, stone, and silt bag). Facing east.



EpsilonASSOCIATES INC.

PHOTOGRAPHIC LOG

Client Name: Eversource

LVCISOUICC

Site Location: Sudbury to Hudson Transmission Reliability Project

Town: Hudson

Photo No.: 4

Date: 11/25/2023

Description:

View of discharge from controls. Discharge appeared mostly clear. Turbidity reading was below 50 NTUs. Discharge did not appear to be leaving the project at time of inspection. Facing east.



Section A – Dewatering Discharges (CGP Part 4.6.3) Complete this section within 24 hours of completing the inspection. (If necessary, complete additional inspection reports for each separate inspection location.)		
Inspector Information		
Inspector Name: Ariel Leclerc	Title: Compliance Monitor, CESSWI, QCIS, QPSWPPP	
Company Name: SWCA Environmental Consultants	Email: ariel.leclerc@swca.com	
Address: 153 Cordaville Road, Suite 130, Southborough, MA 01772	Phone Number: 401-496-8471	
Inspection Details		
Inspection Date: 11/26/2023	Inspection Location: Bridge 130 work off Fort Meadow Brook- Segment 3	
Discharge Start Time: 12:00am (midnight)	Discharge End Time: 12:00am (midnight)	
Rate of Discharge (gallons per day): 188,640 (131 gallons per minute)	Corrective Action Required?¹ ☐ Yes ⊠ No	
Describe Indicators of Pollutant Discharge at Point of Dewatering Discharge:	•	

Describe Indicators of Pollutant Discharge at Point of Dewatering Discharge:

Dewatering setup to corral/bag within work area east of the bridge 130 work. Frac tank is present at this location but is not currently being used.

Dewatering conducted to remove water from cofferdam off Fort Meadow Brook. Pump turned on at 10:09am on 11/08/2023 and will be left on until bridge work is completed in this area. Discharge appeared mostly clear. Turbidity sampling conducted and reading was below 50 NTUs.

- 1. Dewatering water prior to treatment by a dewatering control(s) and the final discharge after treatment; and
- 2. Dewatering control(s); and
- 3. Point of discharge to any receiving waters flowing through or immediately adjacent to the site and/or to constructed or natural site drainage features, storm drain inlets, and other conveyances to receiving waters.

- a sediment plume, suspended solids, unusual color, presence of odor, decreased clarity, or presence of foam; or
- a visible sheen on the water surface or visible oily deposits on the bottom or shoreline of the receiving water.

¹ If you observe any of the following indicators of pollutant discharge, you are required to take corrective action under Part 5.1.5.b:

Section B – Signature and Certification (CGP Part 4.7.2)

MANDATORY: Signature of Operator or "Duly Authorized Representative:"		
Signature: Matthew Devlin	Date: 11/26/2023	
Printed Name: Matt Devlin	Affiliation: Senior Environmental Specialist- Licensing and Permitting- Eversource	
OPTIONAL: Signature of Contractor or Subcontractor		
Signature:	Date: 11/26/2023	
Avril C. Le auer		
Printed Name: Ariel Leclerc, CESSWI, QCIS, QPSWPPP	Affiliation: SWCA Environmental Consultants- Compliance Monitor	

Epsilon

PHOTOGRAPHIC LOG

Client Name: Eversource

Site Location: Sudbury to Hudson Transmission Reliability Project

Town: Hudson

Photo No.: 1

Date: 11/26/2023

Description:

View of work area and pumping operation at bridge 130 in segment 3. Facing west.



Epsilon

PHOTOGRAPHIC LOG

Client Name: Eversource

Site Location: Sudbury to Hudson Transmission Reliability Project

Town: Hudson

Photo No.: 2

Date: 11/26/2023

Description:



Epsilon

PHOTOGRAPHIC LOG

Client Name: Eversource

Site Location: Sudbury to Hudson Transmission Reliability Project

Town: Hudson

Photo No.: 3

Date: 11/26/2023

Description:

View of dewatering controls (straw bale corral with filter fabric, stone, and silt bag). Facing east.



Epsilon

PHOTOGRAPHIC LOG

Client Name: Eversource

Date:

11/26/2023

Site Location: Sudbury to Hudson Transmission Reliability Project

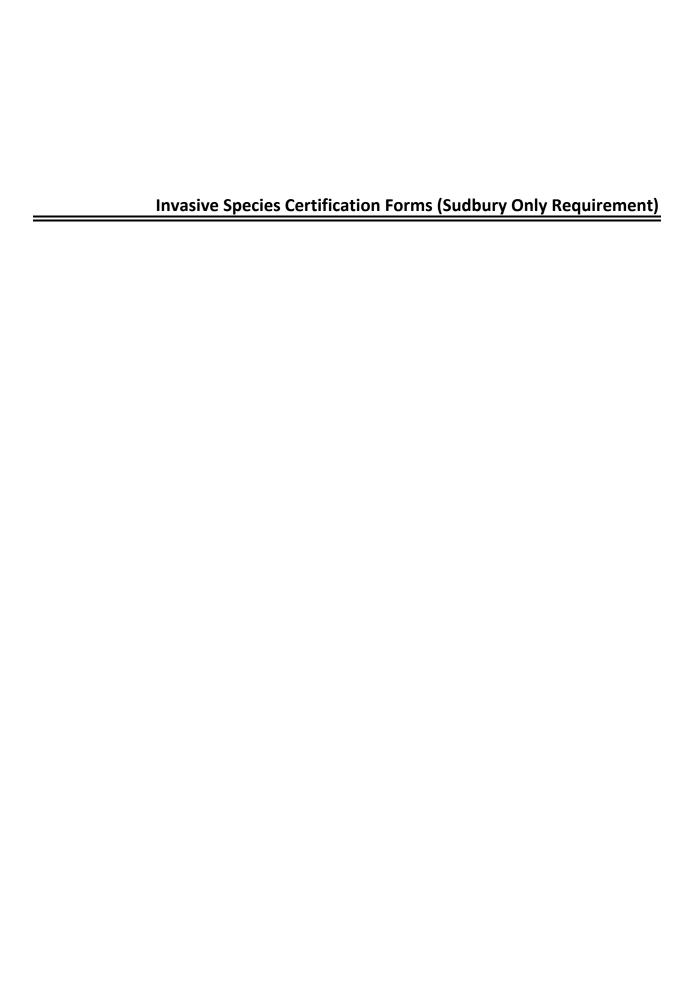
Town: Hudson

Description:

Photo No.: 4

View of discharge from controls. Discharge appeared mostly clear. Turbidity reading was below 50 NTUs. Discharge did not appear to be leaving the project at time of inspection. Facing east.





Sudbury to Hudson Transmission Reliability Project Town of Sudbury

CERTIFICATION FORM FOR INVASIVE SPECIES CONTROL

Certain permit conditions in the Sudbury Conservation Commission Order of Conditions Issued for the Project require all equipment, including timber mats to be cleaned and certified invasive species free, prior to entering the site. Such certification shall be provided to the Commission prior to commencement of mobilization into the site and when equipment is remobilized within the Project site. Therefore a Condition of Contracts for the Prime Contractor, any Subcontractors, and any equipment or mat vendors shall be required to Certify their equipment (each piece of equipment used on site) as 'clean's.

ET EL CORP
(name of firm) pereby Carrifies than
VOLVO EWIBO EXCAVATOR (make, model, and/or type)
BE 23
(equipment ID tag or 4, meets the following
 before entry on to the job site, has been sufficiently cleaned to remove all accumulated mud, debris, plant fragments, and detritus that could harpor seeds, roots, or plant fragments of so-called invasive plant species; and
 that equipment deployed in areas of invasive species (as identified in project plans) shall be cleaned prior to redeployment.
Frank Wickins (printed name) Siper (title) ET 22 027 (Firm)

The signed original of this form one for each piece of equipment (or lot) of mats() is to be given to the Eversource Construction Supervisor assigned to the project.

Equipment may include, but is not limited to buildozers, excavators, backhoes, bucket trucks (tracked or wheeled), pulling equipment, concrete trucks, compressors, drilling equipment, and mats (composite, wood, or other

With regard to invasive species, the definition of clean means tree of accumulated mud, debris, plant fragments, and detritus that could harbor seeds, roots or plant fragments of so-called invasive plant species

Lot of mats is the number of mats that may be transported by one forwarder truck at a time.

HUDSON -> SEG 7

Sudbury to Hudson Transmission Reliability Project Town of Sudbury

CERTIFICATION FORM FOR INVASIVE SPECIES CONTROL

Certain permit conditions in the Sudbury Conservation Commission Order of Conditions Issued for the Project require all equipment, including timber mass to be cleaned and certified invasive species free, prior to entering the site. Such certification shall be provided to the Commission prior to commencement of mobilization into the site and when equipment is remobilized within the Project site. Therefore a Condition of Contracts for the Prime Contractor, any Subcontractors, and any equipment or mat vendors shall be required to Certify their equipment" (each diede of equipment used on site) as 'diean's.

E.T. EL CORP	
(name of firm) hareby	Certifies that
KOMATSU D39 DOZER	
(make, model, c	and (ar type)
DZ326	
(equipment ID tag or #,	meets the following
 before entry on to the job site, has been sufficiently plant fragments, and detritus that could harbon seed plant species; and 	/ cleaned to remove all accumulated mud, debris, ds. roots, or plant fragments of so-called invasive
 that equipment deployed in areas of invasive specie prior to redeployment. 	s (as identified in project plans) shall be cleaned
ETTAN WILKING (Firm)	11/20/23 (dated) (title)

The signed original of this form one for each piece of equipment (or lot" of mats)) is to be given to the Eversource Construction Supervisor assigned to the project.

Equipment may include, but is not limited to buildozers, excavators, backhoes, bucket trucks (tracked or wheeled), pulling equipment, concrete trucks, compressors, ariling equipment, and mats (composite, wood, or other

With regard to invasive species, the definition of clean means free of accumulated mud, debris, plant fragments, and detritus that could harbor seeds, roots, or plant fragments of so-called invasive plant species

Lot of mats is the number of mats that may be transported by one forwarder truck at a time.

Sudbury to Hudson Transmission Reliability Project Town of Sudbury

CERTIFICATION FORM FOR INVASIVE SPECIES CONTROL

Certain permit conditions in the Sudbury Conservation Commission Order of Conditions issued for the Project require all equipment, including timber mats to be cleaned and certified invasive species free, prior to entering the site. Such certification shall be provided to the Commission prior to commencement of mobilization into the site and when equipment is remorbized within the Project site. Therefore a Condition of Contracts for the Prime Contractor, any Subject tractors, and any equipment or mativendors shall be required to Certify their equipment (each piece of equipment used on site) as 'clean's,

E.T. EL CERP	(name of firm) hereby Certifies that
OLVO 145 EXLAVATOR	
	(make, model, and/or type)
BESO	

- 1. Before entry on to the job site, has been sufficiently cleaned to remove all accumulated mud, debris, plant fragments, and detritus that could narbor seeds, roots, or plant fragments of so-called invasive
- 2. that equipment deployed in areas of invasive species (as identified in project plans) shall be cleaned

The Mir Will (signed)		
ETHAN LUICENS (printed name)	11/20/23 dated	
ET XL CORP Signi	OUTER	(tit!e)

The signed original of this form one for each piece of equipment (or lot) of mats!} is to be given to the Eversource Construction Supervisor assigned to the project.

Equipment may include, out is not limited to buildozers, excavators, packhoes, bucket trucks (tracked or wheeled), pulling equipment, concrete trucks, compressors, or ling equipment, and mats icomposite, wood, or other

With regard to invasive species, the definition of clean means tree of accumulated mud, depris, plant fragments, and detritus that could harpon seeds, roots for plant fragments of so-called invasive plant species

Lot of mats is the number of mats that may be transported by one forwarder truck at a time.