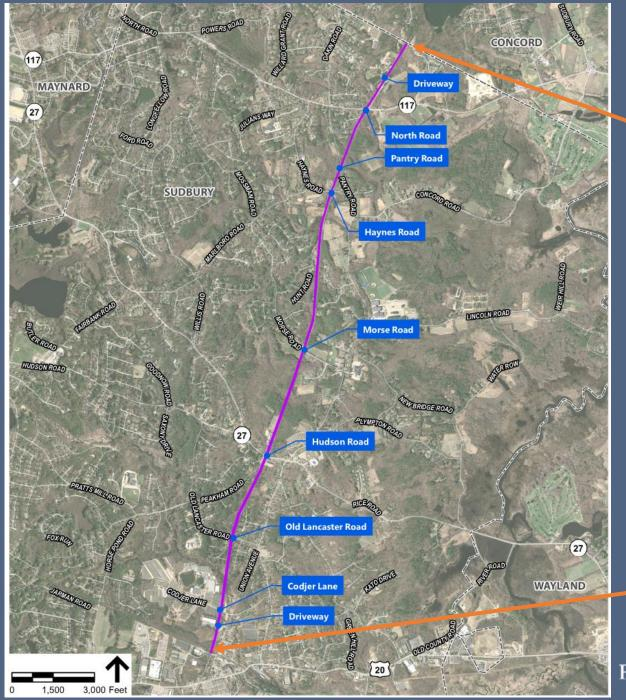


Sudbury Bruce Freeman Rail Trail Task Force Recommendations for 75% Design Select Board Meeting March 16, 2021





Town Line

MBTA Corridor, Near Union Ave. & Station Rd.

FUSS & O'NEILL



#### State, Federal, Municipal Partnership

## **Project Schedule**

- 25% Design
   Submittal
- Fall 2017 & Fall2019

75% & 100% Design Submittal Spring, 2021

Fall, 2021

Construction Starts

Summer, 2022



• July 2020

Project Advertised for Construction

Spring, 2022

- Town Supports Design over one million dollars in design investment.
- MassDOT and Federal Highway Administration, through the Boston Metropolitan
   Planning Organization (MPO), cover design cost estimated at \$13 million (FFY 2022)
- MassDOT Rail Division owns the corridor
- Town leases land from MassDOT and is responsible for the ROW process at design

## Design Team and Task Force Outreach

BFRT Advisory Task Force Meetings	Historical Commission
2/23/2021	2/16/2021
3/2/2021	3/3/2021
3/9/2021	3/9/2021
3/15/2021	Park and Recreation Commission Meeting
	3/1/2021
	Commission on Disability
	3/4/2021
	Historic Districts Commission
Abutter Outreach	3/4/2021
Individual Meetings	Planning Board
Meetings with Geographic Zones	3/10/2021





#### 75% Design Recommendations

- Connections to Town-owned Properties
- Amenities Locations
- Amenities Product Selection

#### Connections to Town-owned Properties

- Broadacres Farm, Morse Road
- Parkinsons (Ti Sales) Field, Hudson Road
- Davis Field, North Road

#### Broadacres Parking and Amenities





## Broadacres Parking and Amenities

Amenity	Broadacres
Parking Lot	32 spaces
Information kiosk/trail head signage	1
Bike racks	4
Benches	2+
Bike repair station	1
Hydration station	1
Recycling/Trash receptacles	1
Pet waste bag dispenser	1
Restroom facility (composting toilet)	1
Picnic area	1
Pavilion	1
Natural play space (made of historic bridge artifacts)	1
Foundation for art installation	1
Interpretive panel	1





## Amenities at Broadacres Parking Lot







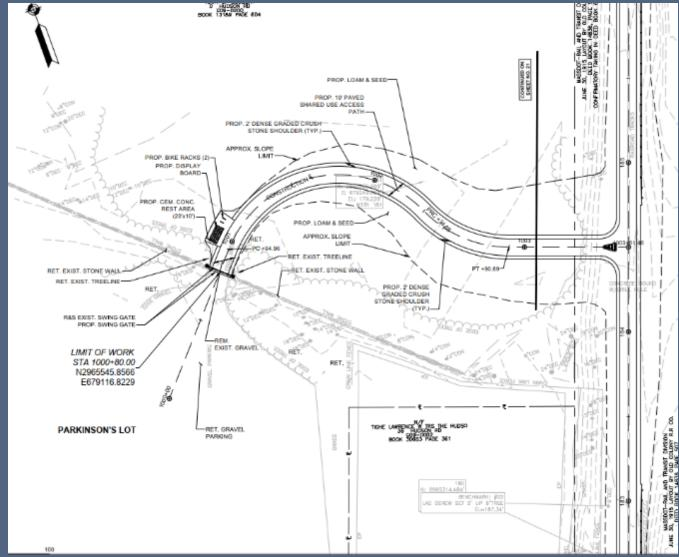
# Parkinson's (Ti-Sales) Field







## Parkinson's (Ti-Sales) Field



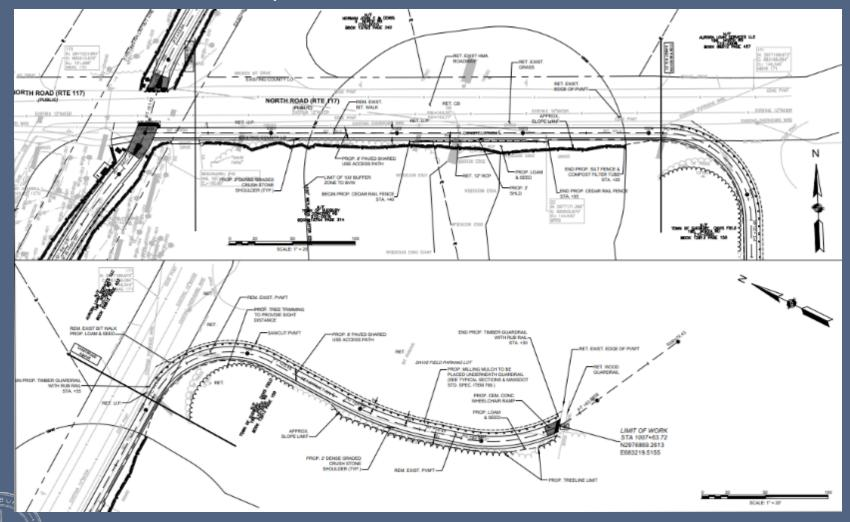




## Ti Sales / Parkinsons Field Amenities

Amenity	Parkinsons Connection	Parkinsons Parking
Information kiosk/trail head signage	1	1
Bike racks	2	2
Benches	2	1
Bike repair station		
Hydration station		
Recycling/Trash receptacles		1
Pet waste bag dispenser		1
Restroom facility (composting toilet)		
Picnic area		
Pavilion		
Natural play space (made of historic bridge artifacts)		?
Foundation for art installation	1	

#### North Road Spur to Davis Rec Field





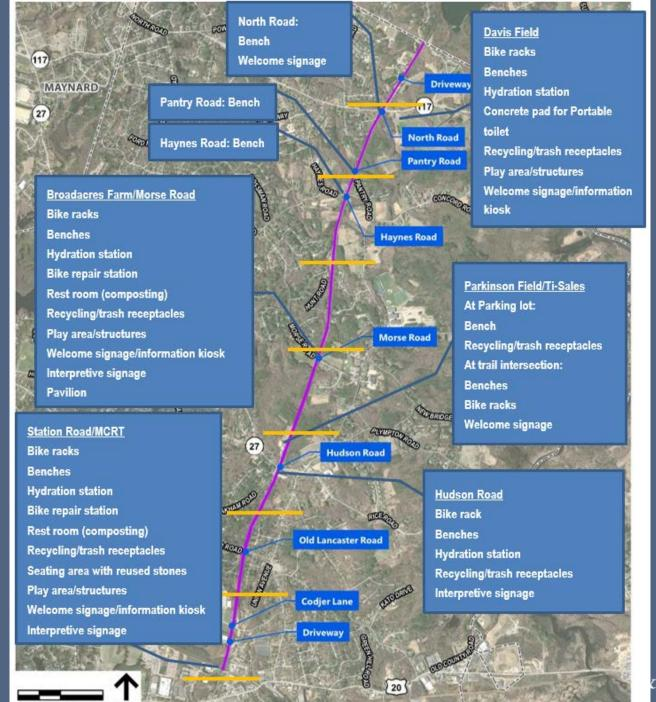
#### North Road and Davis Field Amenities

Amenity	Davis Field	North Road
Information kiosk/trail head signage	1	1
Bike racks	4	1
Benches	1	1
Bike repair station	1	
Hydration station	1	
Recycling/Trash receptacles	1	
Pet waste bag dispenser	1	
Restroom facility (composting toilet)		
Picnic area		
Pavilion		
Natural play space (made of historic bridge artifacts)	1	
Foundation for art installation		





#### Amenities – Locations





1.500

3,000 Feet

cO'NEILL

Amenity	Davis	North Road	Broadacres	Parkinsons Connection	Parkinsons Parking	Hudson Road	MCRT Junction
Information kiosk/trail head							
signage	1	1	1	1	1	1	1
Bike racks	4	1	4	2	2	2	4
Benches	1	1	2+	2	1	1	2
Bike repair station	1		1				1
Hydration station	1		1			1	
Recycling/Trash receptacles	1		1		1	1	
Pet waste bag dispenser	1		1		1		
Restroom facility (composting							
toilet)			1				
Picnic area			1				
Pavilion			1				
Natural play space (made of historic bridge artifacts)	1		1		ý		آ
Foundation for art installation	_		1	1			1



#### Other Roads and Attractions

Amenities and Signs	Town Line	Pantry Road	Haynes Road	Morse Road	Cattle Crossing 190+55	Hudson Road	Old Lancaster Road	Hop Brook
Welcome / Confirmational/					130133			BIOOK
Directional Signage Interpretive Signage (See also addl. List)	X	Х	X	X	X	X	X	X
Bench(es)	1	1	1	1	1	1	1	1
Bike Racks	1	1	1	1	1	1	1	
X means potential concern								





#### Amenities – Product Selection

# Upright Kiosks/Panels








## Metal Benches, Bike Racks, Trash Receptacles

"Historic Sudbury" Green Color





## Hydration Station




## Bike Repair Station





# Nature-based Play Area & Historic Bridge Artifacts Interpretation







# Wayfinding Signage











14.25

#### Interpretive Signage







#### Preservation of Historic Resources

Whistle Post



RR Signal



Rail Rest



**Cattle Crossing** 




## Interpretive Signage – Locations/Content/Types

Sudbury Interpretive signage		
Locations		
Location	Content	Туре
North Road intersection	History of North Sudbury	On BFRT Kiosk
Mass Central and Lowell &		
Framingham Railroad History	Junction with Mass Central Rail Trail	On BFRT Kiosk
Broadacres Farm	History of Haynes Farm	On BFRT Kiosk
Hudson Road intersection	Town Center History	On BFRT Kiosk
David Field Parking area	Davis Field site history	On BFRT Kiosk
South of North Road	North Sudbury Railroad Station	NPS Standard
TBD	History of Lowell-Framingham Line	NPS Standard
TBD	Cavicchio – history of agriculture in Sudbury	NPS Standard
At Survey Section 190+55	Cattle crossing	NPS Standard
Hop Brook crossing	Hop Brook Bridge history	NPS Standard
Hop Brook crossing	Hop Brook Watershed	NPS Standard
North of Hudson Road	Siding at Freight House	NPS Standard
	Watershed Divide between Pantry and Hop	
TBD	Brook watersheds	
Pantry Brook Crossing	Pantry Brook Watershed	NPS Standard
TBD	Vernal Pool	NPS Standard
TBD	Glacial Erratic	NPS Standard
Various	Mile posts	Small
Various	Whistle posts	Small
Various	Rail rests	Small
South of Hudson Road	Signal tower	Small









Questions and Comments



