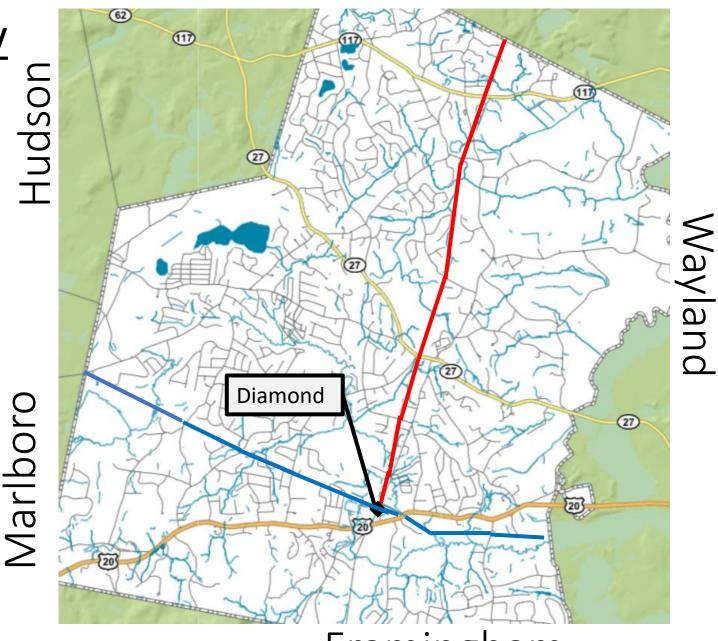


Concord

Two Rail Trails in Sudbury

The Bruce Freeman Rail
Trail and the Mass
Central Rail Trail are
now being constructed.

They will intersect at the "diamond," just north of Route 20 near Union Ave.



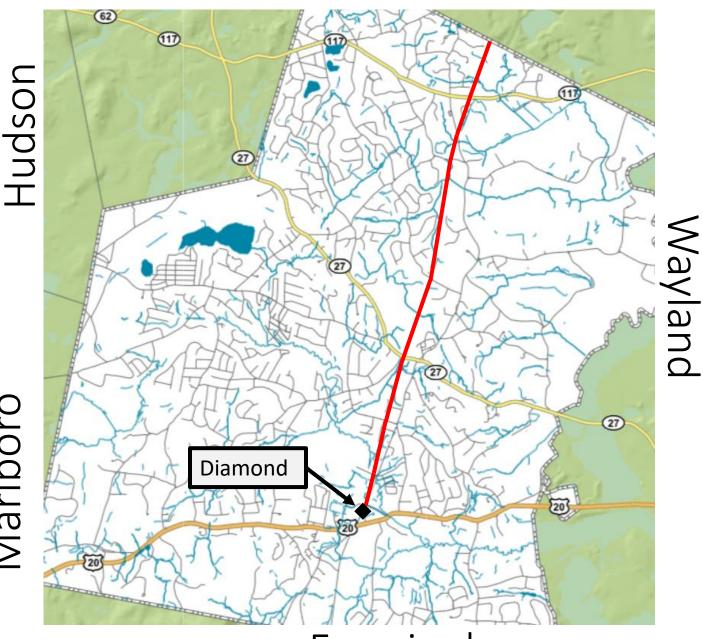
segment of the

Bruce Freeman Rail Trail

FEATURES

- 4.4 miles of paved path
 From Concord/Sudbury line to Station
 Road (the diamond)
- Trail is 10 feet wide with 2-foot shoulders
- Trail is fully ADA accessible
- Brook crossings at Pantry Brook and Hop Brook
- Trail is 100% emergency vehicle accessible end-to-end

Concord



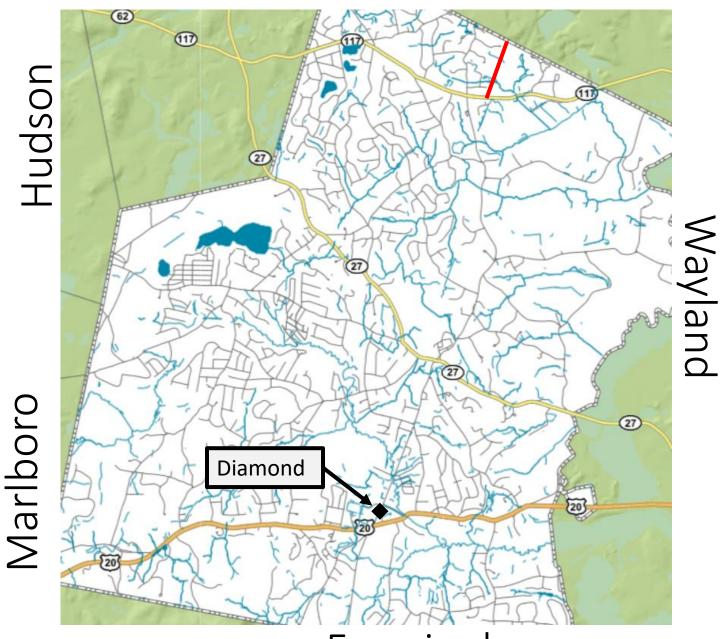
segment of the

Bruce Freeman Rail Trail

Road Crossings, north to south

• Rt. 117 (North Road)

Concord



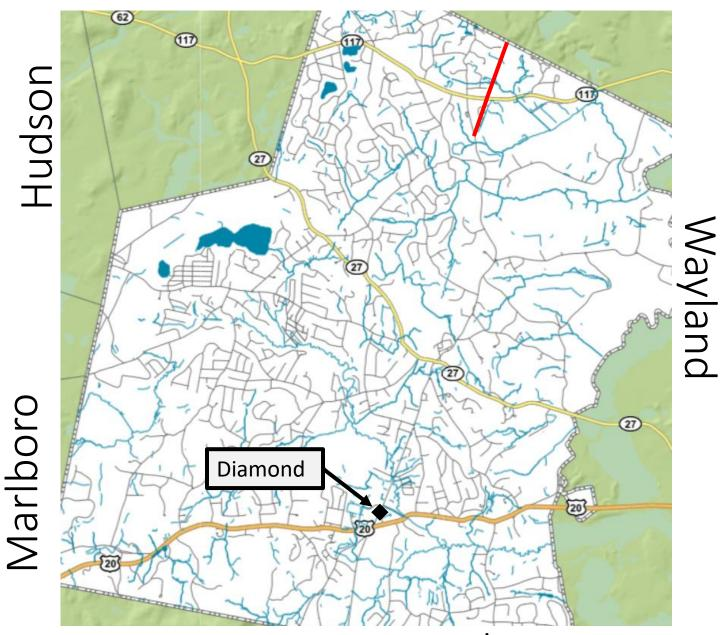
segment of the

Bruce Freeman Rail Trail

Road Crossings, north to south

- Rt. 117 (North Road)
- Pantry Road

Concord



segment of the

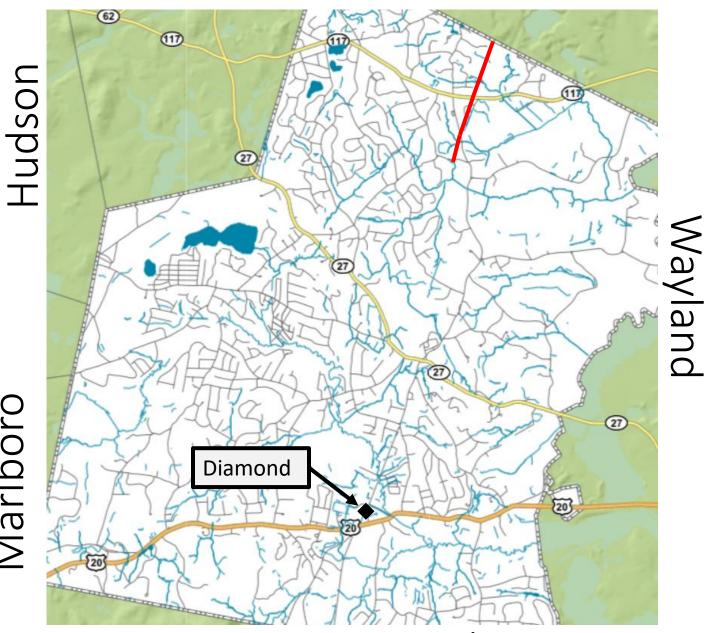
Bruce Freeman Rail Trail

Marlboro

Road Crossings, north to south

- Rt. 117 (North Road)
- **Pantry Road**
- **Haynes Road**

Concord



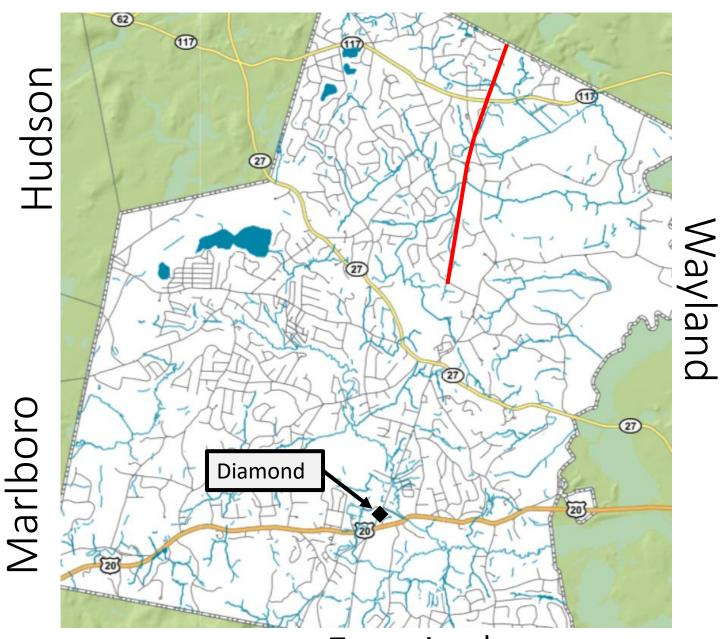
segment of the

Bruce Freeman Rail Trail

Road Crossings, north to south

- Rt. 117 (North Road)
- Pantry Road
- Haynes Road
- Morse Road

Concord



segment of the

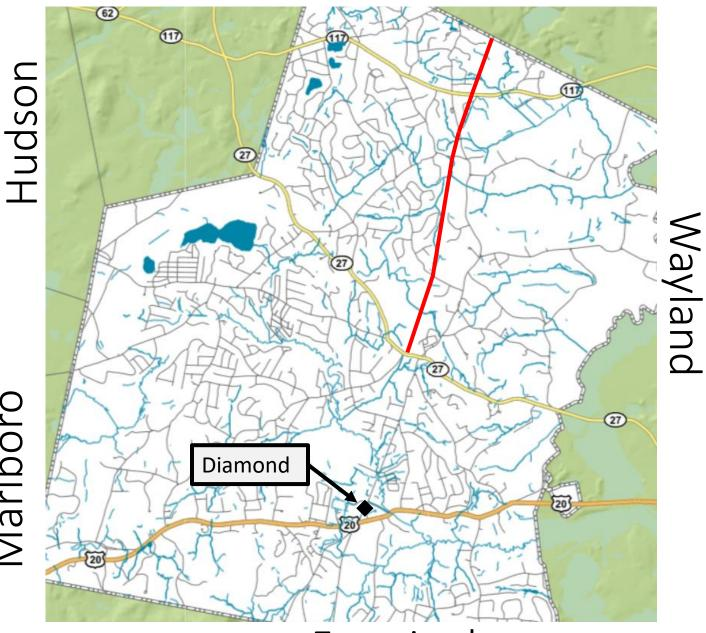
Bruce Freeman Rail Trail

Marlboro

Road Crossings, north to south

- Rt. 117 (North Road)
- **Pantry Road**
- **Haynes Road**
- **Morse Road**
- Hudson Road, Rt. 27

Concord



segment of the

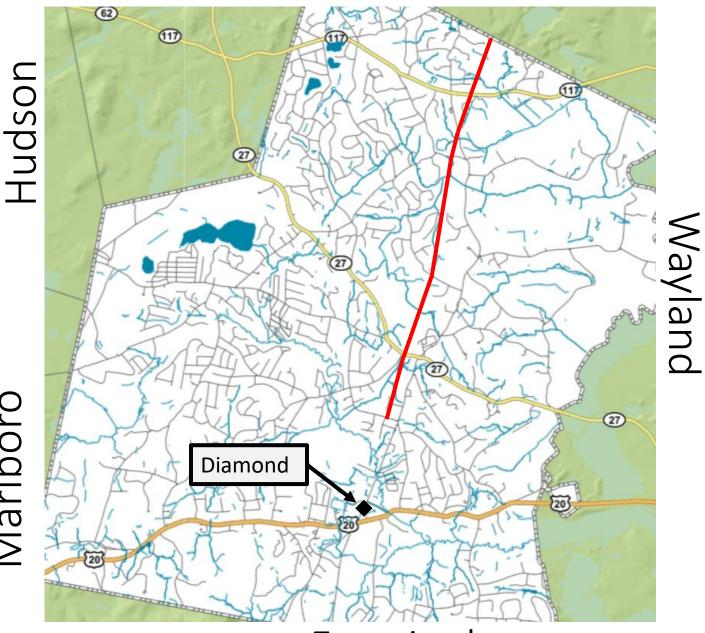
Bruce Freeman Rail Trail

Marlboro

Road Crossings, north to south

- Rt. 117 (North Road)
- **Pantry Road**
- **Haynes Road**
- **Morse Road**
- Hudson Road, Rt. 27
- Old Lancaster Rd.

Concord



segment of the

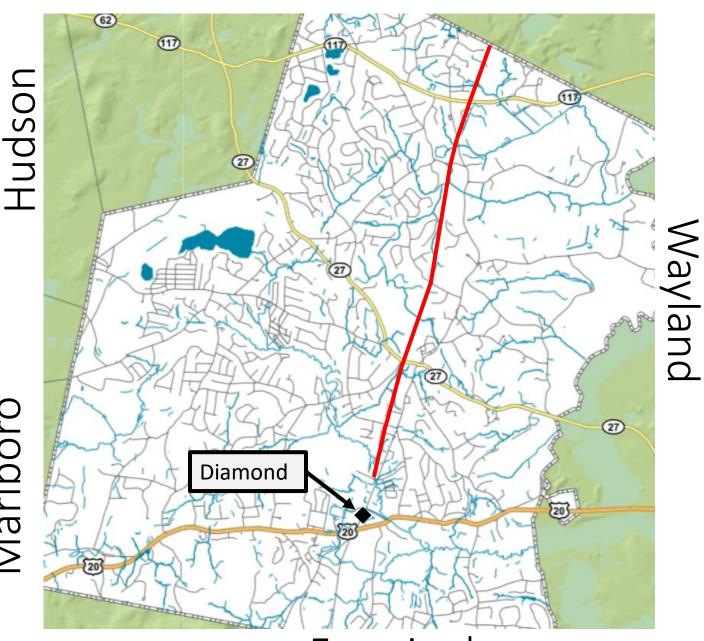
Bruce Freeman Rail Trail

Marlboro

Road Crossings, north to south

- Rt. 117 (North Road)
- **Pantry Road**
- **Haynes Road**
- **Morse Road**
- Hudson Road, Rt. 27
- Old Lancaster Rd.
- Codjer Lane

Concord



segment of the

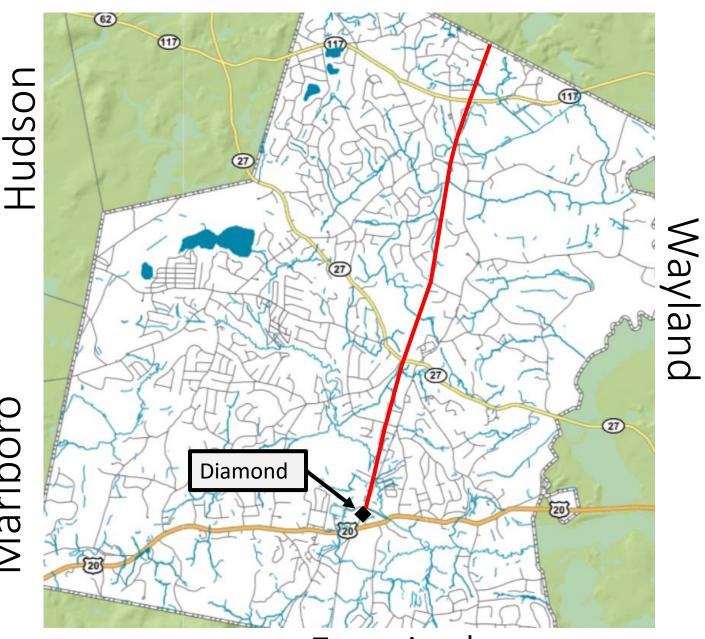
Bruce Freeman Rail Trail

Road Crossings, north to south

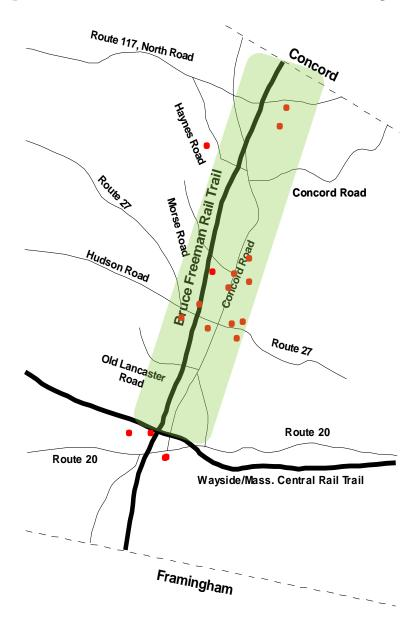
- Rt. 117 (North Road)
- **Pantry Road**
- **Haynes Road**
- Morse Road
- Hudson Road, Rt. 27
- Old Lancaster Rd.
- Codjer Lane
- **Station Road Diamond**

Marlboro


Concord



Some spots that are easily accessed from Sudbury's BFRT



- Frost Farm (residential)
- Davis Field (recreation)
- Haynes Elementary School
- Lincoln-Sudbury High School
- Featherland Fields & Recreation Area
- Broadacres Farm
- Nixon Elementary School
- St. Elizabeth Church
- Parkinson Fields (recreation)
- Sudbury Town Square (commercial)
- Town Center, Town Hall
- Noyes Elementary School
- Heritage Park
- Police & Fire Department Headquarters
- Chiswick Park Area (commercial)
- Sudbury Commercial District
- Meadow Walk, residential and commercial



Rail removal near Ti Sales

Railroad tie removal near Hudson Road



Extending the Sudbury segment of the Bruce Freeman Rail Trail

Planning has begun to extend the Bruce Freeman Rail Trail south from the diamond to Rt. 20 and to the Framingham line.

Concord

